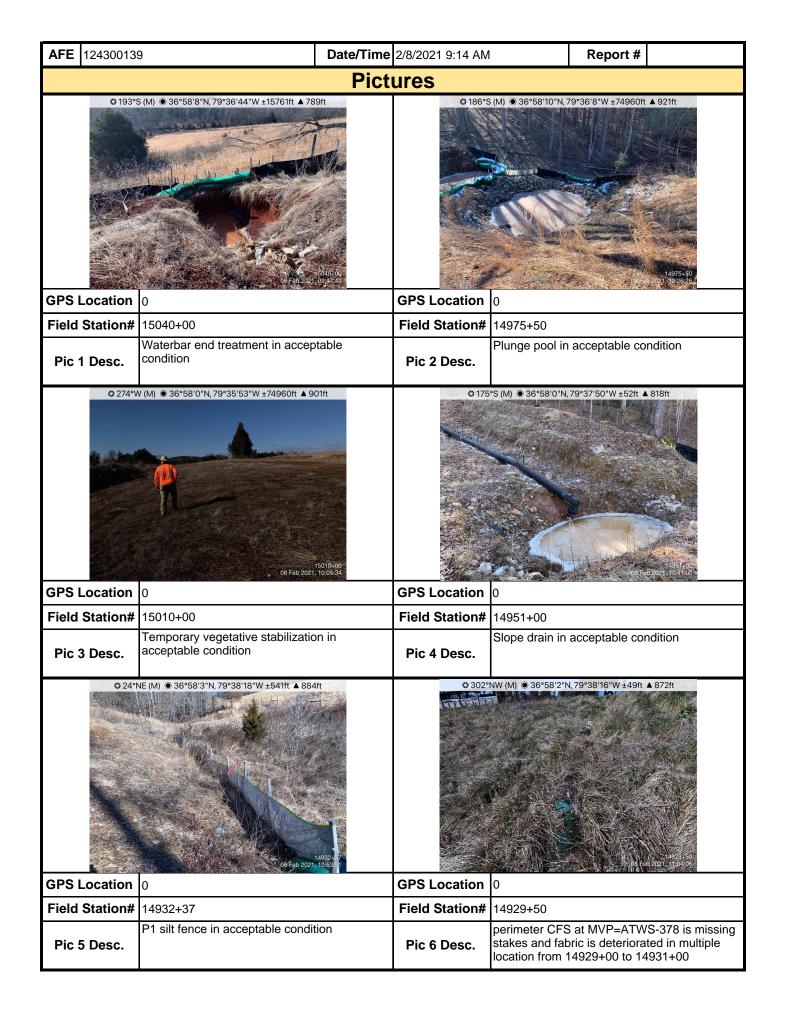
Mour Mour	tain Valley	, , , , , , , , , , , , , , , , , , ,	Visu	ıal S	Site I	ns	specti	on R	epc	ort		
Project Nar	<b>ne</b> H-600 Pi	peline Spread	I	Al	FE 124	300	139	Spr	ead	H-600 Pipe	eline	Spread I
Contract	or Precision			•	•			Repo	ort#	19801		
Inspect	or Justin Bu	rch						Date/T	ime	2/8/2021 9	:14	AM
Permit #	TBD		Inspection	Туре	VA SW	PP		Station	n Beg	in 14928-	+52	
State	VA		Inspection	Area	Full			Statio	on Er	nd 15063-	+95	
County	Franklin/Pitts	ylvania	Gr	ound	Frozen			1	Гетр	erature (º	F)	48.00
Municipality	Chatham		We	ather	Sunny				Rain	Gauge (i	n)	0.60
							Rain Ac	cumula	tion <sup>-</sup>	Time (day	s)	6.00
1. Are the appro	oved (stamp	ed) E&S Pla	n and PCSM Pla	an pre	sent on	site	9?					Yes
2. Are there act (If yes, notify		-	of the limits of d Permitting Coo						-	•		No
3. Is Constructi followed? (If			the construction nental Permitting								g	Yes
4. E&S BMPs ( is required.)	(List BMPs a	nd note if ins	talled and main	tained	as per	the	plan. If o	corrective	e actio	on is need	led,	a picture
Εŧ	&S BMPs		Compliance Level		Correc	ctiv	e Action			rective Frame	R	Date epaired
Waterbar End Tre	eatment	A	Acceptable									
Plunge Pool		A	Acceptable									
Vegetative Stabili	ization (Temp	orary) A	Acceptable									
Slope Drain Pipe		A	Acceptable									
Silt Fence (Reinfo	orce Filter Fer	nce)	Acceptable									
Compost Filter So	ock	C	Communication									
5. Site Conditi	ons											
Is an unauthoriz beyond defined a photo and imn	limits of dist	urbance resu	ılting from earth	distur	bance a	ctiv	ity or ine	-				No
Have inactive di	sturbed area	ıs (stockpiles	s, final grade) be	een sta	bilized	per	state req	uiremen	ts?			Yes
Are slopes 3:1 a												Yes
Has a new slip/s	slide been ob	served? (If	yes, complete S	slide R	eport Fo	orm	1)					No

	FE 124300139									
7. Identify all remedial measures that have been taken since the previous inspection was conducted.  Comments (Reference above questions as appropriate.)  The El performed a SWPPP inspection from 14928+52 to 15063+85 (Ramsey Memorial Road to Armstrong Road). The	•									
Comments (Reference above questions as appropriate.)  The EI performed a SWPPP inspection from 14928+52 to 15063+85 (Ramsey Memorial Road to Armstrong Road). The	PCSM BMPs									
Comments (Reference above questions as appropriate.)  The EI performed a SWPPP inspection from 14928+52 to 15063+85 (Ramsey Memorial Road to Armstrong Road). The										
Comments (Reference above questions as appropriate.)  The EI performed a SWPPP inspection from 14928+52 to 15063+85 (Ramsey Memorial Road to Armstrong Road). The										
Comments (Reference above questions as appropriate.)  The EI performed a SWPPP inspection from 14928+52 to 15063+85 (Ramsey Memorial Road to Armstrong Road). The										
Comments (Reference above questions as appropriate.)  The EI performed a SWPPP inspection from 14928+52 to 15063+85 (Ramsey Memorial Road to Armstrong Road). The										
Comments (Reference above questions as appropriate.)  The EI performed a SWPPP inspection from 14928+52 to 15063+85 (Ramsey Memorial Road to Armstrong Road). The										
Comments (Reference above questions as appropriate.)  The EI performed a SWPPP inspection from 14928+52 to 15063+85 (Ramsey Memorial Road to Armstrong Road). The										
The EI performed a SWPPP inspection from 14928+52 to 15063+85 (Ramsey Memorial Road to Armstrong Road). The	L Lidentify all remedial measures that have been taken since the previous inspection was conducted.									
The EI performed a SWPPP inspection from 14928+52 to 15063+85 (Ramsey Memorial Road to Armstrong Road). The										
	mments (Reference above questions									
for the punch list which was perimeter CFS missing stakes and CFS fabric deteriorated in multiple location at MVP-ATWS-Other ECDs inspected were in compliance at the time of inspection.  Since the last SWPPP inspection the inspection area has received two precipitation events totaling 0.60" of precipitation at Indian Cave road and 0.60" of precipitation at Armstrong Road.  The ROW ground condition is a combination of frozen and wet.  At the time of inspection temporary vegetative stabilization was adequately established to inhibit erosion.  At the time of inspection permanent vegetative stabilization was sufficiently established from 14960+00 to 14981+00. From 14988+00 to 14995+00 permanent vegetative stabilization has been established but the area has been grazed heavily by or resulting in diminished growth.										
Note: It is a condition of National Pollutant Discharge Elimination System and Erosion and Sediment permits that										

weekly basis and after each stormwater event. Please list in the space provided comments to note if repairs or replacement are needed or have been made for BMPs as a result of the inspection. Failure to conduct the required inspection may result in permit suspension or the imposition of civil penalties. If supplemental monitoring is required as part of a permit condition this form may be used to meet those monitoring requirements.

maintenance program be conducted to provide for the operation and maintenance of all BMPs to be inspected on a



<b>AFE</b> 124300139		<b>Date/Time</b> 2/8/2021 9:14	te/Time 2/8/2021 9:14 AM Report #					
		Pictures						
	Insert image here		Insert im	age here				
GPS Location		GPS Location	on					
Field Station#		Field Station	n#					
Pic 7 Desc.		Pic 8 Desc						
	Insert image here			age here				
GPS Location		GPS Location						
Field Station#		Field Station	n#					
Pic 9 Desc.		Pic 10 Desc	: <b>.</b>					
	Insert image here		Insert im	age here				
GPS Location		GPS Location	on					
Field Station#		Field Station	n#	<u> </u>				
Pic 11 Desc.		Pic 12 Desc	<b>.</b> .					

<b>AFE</b> 124300139		Date/Time 2/8	te/Time 2/8/2021 9:14 AM Report #				
		Pictu	res				
	Insert image here			Insert im	age here		
GPS Location		G	SPS Location				
Field Station#		F	ield Station#				
Pic 13 Desc.		F	Pic 14 Desc.				
	Insert image here		,	Insert im	age here		
GPS Location		G	PS Location				
Field Station#		F	ield Station#				
Pic 15 Desc.		F	Pic 16 Desc.				
	Insert image here			Insert im	age here		
GPS Location		G	SPS Location				
Field Station#		F	ield Station#				
Pic 17 Desc.		F	Pic 18 Desc.				

Moun	V	ain Valley		Visu	ual S	Site Ins	specti	on R	ерс	rt		
Project Nan	ne	H-600 Pipe	eline Spread	П	Α	FE 124300	)139	Spr	ead	H-600 Pip	eline	Spread I
Contract	or	Precision						Repo	ort#	19806		
Inspect	or	John White	)					Date/T	ime	2/8/2021	11:14	1 AM
Permit #	ТВІ	D		Inspection	Туре	VA SWPP		Station	n Beg	in 15772	2+27	
State	VA			Inspection	Area	Full		Statio	on Er	15947	'+64	
County	Pitt	sylvania		Gr	ound	Frozen		T	Гетр	erature (	°F)	32.00
Municipality	Cha	atham		We	ather	Sunny		Rain Gauge (in)			0.70	
							Rain Ac	cumula	tion 1	Time (da	ys)	6.00
1. Are the appro	ove	d (stampe	d) E&S Pla	n and PCSM PI	an pre	sent on site	e?					Yes
2. Are there act (If yes, notify				of the limits of c Permitting Coo					vings?			No
3. Is Construction followed? (If		•		the constructior nental Permittin			•		•		ng	Yes
4. E&S BMPs ( is required.)	List	BMPs and	d note if in	stalled and mair	ntained	as per the	e plan. If o	corrective	e actio	on is nee	ded,	a picture
E8	&S I	BMPs		Compliance Level	Corrective Action				rective Frame	R	Date epaired	
Compost Filter Sc	ock		,	Acceptable								
Cleanwater Divers	sion	ı Pipe	,	Acceptable								
Equipment Bridge	)		,	Acceptable								
Erosion Control B	lanl	<b>ket</b>	,	Acceptable								
Housekeeping			,	Acceptable								
Rock-lined Chann	nel		,	Acceptable								
Sensitive Resource	ce E	Buffer	,	Acceptable								
Sensitive Resource	ce S	Signage	1	Acceptable								
Silt Fence (Filter I	Fab	ric Fence)	(	Communication	Contra	ctor is work	ing on repa	airing				
5. Site Condition	ons	<u> </u>										
Is an unauthorized discharge (such as sediment, gravel, oil, HDD fluid, etc.) occurring to waters, wetlands, or beyond defined limits of disturbance resulting from earth disturbance activity or ineffective BMP? If yes, take a photo and immediately contact MVP Environmental Permitting Coordinator.								No				
Have inactive dis	stur	bed areas	(stockpile	s, final grade) b	een sta	abilized per	state req	uirement	ts?			Yes
Are slopes 3:1 a	nd	greater sta	abilized wit	h appropriate Bl	MPs as	per E&S	plans?					Yes
Has a new slip/s	lide	been obs	erved? (If	yes, complete S	Slide R	eport Form	n)					No

<b>AFE</b> 124300139	Date/Tir	ne 2/8/2021 11:14 AM	Report # 198	06
<b>6. PCSM BMPs</b> (List BMPs and note if picture is required.)	installed and ma	intained as per the plan. If corr	ective action is nee	eded, a
PCSM BMPs	Compliance Level	Corrective Action	Corrective Time Frame	Date Repaired
			+	
7. Identify all remedial measures that ha	ave been taken s	since the previous inspection wa	as conducted.	
Comments (Reference above questions				
Checked rain gauges, Anderson Mill #2=.8", were issues identified and added to the pund was added to the punch list there were no is	ch list. The Contract	ctor is working on repairing the ide		
Note: It is a condition of National Polluta maintenance program be conducted to p				
weekly basis and after each stormwater				

replacement are needed or have been made for BMPs as a result of the inspection. Failure to conduct the required inspection may result in permit suspension or the imposition of civil penalties. If supplemental monitoring is required

as part of a permit condition this form may be used to meet those monitoring requirements.



<b>AFE</b> 124300139	)	<b>Date/Time</b> 2/8/2021 11:14 AM				
		Pict	ures			
West Elevatio	1000万 (6.70 pp.) 200 pp.		South East Elev 0 305'HW (T) ● 36'52'27'N, 79'23'44	"W±14432ft	age here	
	0		GPS Location			
Field Station#			Field Station#			
Pic 7 Desc.	Observing rock drain, sump and	end treatment		Observing safe maintenance	ety fence that re	equires
South East Elev ● 301*NW (T) ● 36*52*0*N, 79*24*2			North East Elev 0.217*9W(f)	"W±12608ft ▲ 819ft	age here	
GPS Location	0		GPS Location	0		
Field Station#	15781+00		Field Station#	15775+00		
Pic 9 Desc.	Observing buffer, signage, equip and ECD's	ment crossing	Pic 10 Desc.	Observing tem end treatment	porary stabiliza	ation, sump and
	Insert image here			Insert im	age here	
GPS Location			GPS Location			
Field Station#			Field Station#			
Pic 11 Desc.			Pic 12 Desc.			

<b>AFE</b> 124300139		Date/Time 2	2/8/2021 11:14 AN	Report #				
		Pictu	ıres					
	Insert image here		Insert image here					
GPS Location		(	GPS Location					
Field Station#			Field Station#					
Pic 13 Desc.			Pic 14 Desc.					
	Insert image here		,	Insert im	age here			
GPS Location			GPS Location					
Field Station#			Field Station#					
Pic 15 Desc.			Pic 16 Desc.					
	Insert image here			Insert im	age here			
GPS Location			GPS Location					
Field Station#			Field Station#					
Pic 17 Desc.			Pic 18 Desc.					

Mour Mour	tain Valley		Visu	ual S	Site I	ns	specti	on R	ерс	ort		
Project Nar	ne H-600 Pip	eline Spread I		Al	F <b>E</b> 124	300	139	Spr	read	H-600 Pipe	eline	Spread I
Contract	or Precision			•	•			Repo	ort#	19811		
Inspect	or Charles H	ead						Date/T	ime	2/8/2021 1	2:45	5 PM
Permit #	TBD		Inspection	Туре	VA SW	PP		Station	n Beg	in 14546+	-75	
State	VA		Inspection	Area	Full			Stati	on Er	nd 14649+	-67	
County	Franklin		Gr	ound	Muddy			1	Гетр	erature (º	F)	40.00
Municipality	N/A		We	ather	Sunny				Rain	Gauge (i	n)	0.40
					•		Rain Ad	cumula	tion	Γime (day	s)	1.00
1. Are the appro	oved (stampe	ed) E&S Plan	and PCSM PI	an pre	sent on	site	e?					Yes
2. Are there act (If yes, notify			the limits of cermitting Coo									No
3. Is Constructi followed? (If			e constructior ntal Permittin								9	Yes
4. E&S BMPs ( is required.)	(List BMPs an	d note if insta	alled and mair	ntained	as per	the	plan. If o	corrective	e acti	on is need	ed,	a picture
E	&S BMPs	C	Compliance Level		Corre	ctiv	e Action			rective Frame	R	Date epaired
Compost Filter So	ock	Ac	ceptable									
Equipment Bridge	Э	Ac	ceptable									
Rock Constructio	n Entrance	Ac	ceptable									
Sensitive Resour	ce Buffer	Ac	ceptable									
Sensitive Resour	ce Signage	Ac	ceptable									
Silt Fence (Filter	Fabric Fence)	Co	mmunication	Replac	e fence							
Vegetative Stabili	ization (Tempo	orary) Ac	ceptable									
5. Site Conditi	ons											
Is an unauthorized discharge (such as sediment, gravel, oil, HDD fluid, etc.) occurring to waters, wetlands, or beyond defined limits of disturbance resulting from earth disturbance activity or ineffective BMP? If yes, take a photo and immediately contact MVP Environmental Permitting Coordinator.									No			
Have inactive di	sturbed area	s (stockpiles,	final grade) be	een sta	bilized	per	state req	luiremen	ts?			Yes
Are slopes 3:1 a	and greater st	abilized with a	appropriate Bl	MPs as	per E8	&S p	olans?					Yes
Has a new slip/s	slide been ob	served? (If ye	es, complete S	Slide R	eport F	orm	1)					No

<b>AFE</b> 124300139	Date/1	Fime 2/8/2021 12:45 PM	Report # 19811						
6. PCSM BMPs (List BMPs and note if	installed and n	naintained as per the plan. If corre	ective action is nee	eded, a					
picture is required.)  PCSM BMPs	Compliance Level	Corrective Action	Corrective Time Frame	Date Repaired					
7. Identify all remedial measures that have been taken since the previous inspection was conducted.									
Comments (Reference above question	s as appropriate	e.)							
SWPPP inspection of Spread I. Inspection water bars, sumps, end treatments, CWDs, Seeding and stabilization practices are prog Streams running clean and clear of sedimental below and on daily punch list.	stabilization and gressing. Contrac	seeding activities, and general ROW tor has addressed and continues to a	conditions. BMPs liddress maintenance	sted above. e issues.					
Note: It is a condition of National Pollut	ant Discharge F	Flimination System and Frosion an	nd Sediment nerm	its that a					

weekly basis and after each stormwater event. Please list in the space provided comments to note if repairs or replacement are needed or have been made for BMPs as a result of the inspection. Failure to conduct the required inspection may result in permit suspension or the imposition of civil penalties. If supplemental monitoring is required as part of a permit condition this form may be used to meet those monitoring requirements.

Page 2 of 5

maintenance program be conducted to provide for the operation and maintenance of all BMPs to be inspected on a

MVP-34 REV 3



<b>AFE</b> 124300139		<b>Date/Time</b> 2/8/2021 12:45 F			
		Pictures			
	Insert image here		Insert im	age here	
GPS Location		GPS Location			
Field Station#		Field Station#			
Pic 7 Desc.		Pic 8 Desc.			
	Insert image here			age here	
GPS Location		GPS Location			
Field Station#		Field Station#			
Pic 9 Desc.		Pic 10 Desc.			
	Insert image here		Insert im	age here	
GPS Location		GPS Location			
Field Station#		Field Station#			
Pic 11 Desc.		Pic 12 Desc.			

<b>AFE</b> 124300139		<b>Date/Time</b> 2/8/2021 12:45 PI	М	Report #			
		Pictures					
	Insert image here		Insert image here  GPS Location				
GPS Location		GPS Location					
Field Station#		Field Station#					
Pic 13 Desc.		Pic 14 Desc.					
	Insert image here		Insert im	age here			
GPS Location		GPS Location					
Field Station#		Field Station#					
Pic 15 Desc.		Pic 16 Desc.					
	Insert image here		Insert im	age here			
GPS Location		GPS Location					
Field Station#		Field Station#					
Pic 17 Desc.		Pic 18 Desc.					

Mour Mour	ita V	ain Valley		Visu	ual S	ite In	specti	on F	Repo	ort		
Project Nar	ne	H-600 Pipe	line Spread	I	Al	E 12430	0139	Sı	oread	H-600 Pi	peline	Spread I
Contract	or	Precision				<u> </u>		Rep	ort #	19812		
Inspect	or	Ben Dave	nport					Date	Time	2/8/2021	12:57	7 PM
Permit #	ТВІ	)		Inspection	Туре	VA SWPP	1	Statio	n Beg	<b>in</b> 1406	2+17	
State	VA			Inspection	Area	Partial		Sta	tion E	nd 1417	1+36	
County	Fra	nklin		Gr	ound	Muddy			Temp	erature	(°F)	43.00
Municipality	N/A	١		We	ather	Sunny			Rair	Gauge	(in)	0.25
							Rain Ac	cumu	ation	Time (da	ıys)	1.00
1. Are the appro	ove	d (stampe	d) E&S Pla	n and PCSM PI	an pres	sent on sit	te?					Yes
2. Are there act			•						_	)		No
				Permitting Coo					•			110
3. Is Construction followed? (If		•		the constructior nental Permittin			•				ng	Yes
4. E&S BMPs ( is required.)					_						ded,	a picture
E	&S E	BMPs		Compliance Level		Correcti	ve Action			rective Frame	R	Date epaired
Silt Fence (Filter	Fabı	ric Fence)	O	Communication	Routine	e maintena	nce. Repla	ce ineff	Addres	sed	2/8	/2021
Rock Constructio	n Er	ntrance	,	Acceptable								
5. Site Condition	ons	3										
ls an unauthoriz beyond defined a photo and imn	limit	ts of distur	bance resu	ulting from earth	disturl	oance act	ivity or inef	-				No
Have inactive di	stur	bed areas	(stockpiles	s, final grade) be	een sta	bilized pe	r state req	uireme	nts?			Yes
Are slopes 3:1 a						•	•					Yes
Has a new slip/s	lide	been obs	erved? (If	yes, complete S	Slide R	eport Forr	n)					No

<b>AFE</b> 124300139	Date/Tin	ne 2/8/2021 12:57 PM	Report # 198	312
6. PCSM BMPs (List BMPs and note if	installed and mai	ntained as per the plan. If cor	rective action is ne	eded, a
picture is required.)	Compliance	Operative Action	Corrective	Date
PCSM BMPs	Level	Corrective Action	Time Frame	Repaired
	<u> </u>			
	[			
	+			
	[			
			1	
	<del>                                     </del>		+	
			1	
7. Identify all remedial measures that h	nave been taken s	ince the previous inspection wa	as conducted.	
Comments (Reference above question	s as appropriate.)			
-Available for work -Received instruction from Lead EI for daily -Checked rain gauges in covered area -Performed SWPPP inspection on portion of -Sunny with muddy ground conditions durin -Covered territory between station# 140624 -Met with environmental crew at Bonbrook -Walked ROW making note of condition of of -Perimeter controls and ECD's were inspect -Inspection observed condition of water bar -Verified the completion of punch list items -Continue to monitor ROW for signs of eros -Observed contractor staging stabilization of -Multiple environmental/maintenance issues -Bonbrook Mill rain gauge: 0.25 inches reco	of MVP Spread I sec ag inspection 1-17-14171+36 (Bonk Mill RC2 ROW and environmented; multiple issues as, sumps, and end to in section sion materials CIS Bonbros is identified in section	prook Mill RC2 to Angle Plantation ental controls identified creatments along ROW; no issues book Mill RC2	·	
<b>Note:</b> It is a condition of National Pollut	ant Discharge Elir	nination System and Erosion a	nd Sediment perm	its that a

maintenance program be conducted to provide for the operation and maintenance of all BMPs to be inspected on a weekly basis and after each stormwater event. Please list in the space provided comments to note if repairs or replacement are needed or have been made for BMPs as a result of the inspection. Failure to conduct the required inspection may result in permit suspension or the imposition of civil penalties. If supplemental monitoring is required as part of a permit condition this form may be used to meet those monitoring requirements.

<b>AFE</b> 12430013	9	Date/Time	2/8/2021 12:57 Pi	М	Report #	
		Pictu	ures			
		08.2021 12:47:15 12:4 Ft ALT 1201 Ft	37'352" N 79'52 Rocky Modnt	17" W 286"W COURSE 10 VA 24151, United States		02.08.2021 11:21:52 +/-62.4 Ft ALT 1181 Ft
GPS Location	1		GPS Location	2		
Field Station#	14062+17		Field Station#	14076+00		
Pic 1 Desc.	Contractor staging stabilization m Bonbrook Mill RC2	aterials at	Pic 2 Desc.		enance. Replace as reached effec	
		08.2021 11:27:12 56.8 Ft ALT 1175 Ft	37'3'44" N 79'51 Rocky Mount	"21" W 202"S COURSE 21 VA 24151, United States	16° GPS	02.08.2021 11:50:39 +/-47.8 Ft ALT 1157 Ft
GPS Location	3		<b>GPS Location</b>	4		
Field Station#	14083+50		Field Station#	14126+50		
Pic 3 Desc.	Routine maintenance. Replace ro fence which has reached effective		Pic 4 Desc.		enance. Replace as reached effect of fabric.	
		08.2021 12:05:10 62.1 Ft ALT 1001 Ft		1114" W 19"N COURSE -1 VA 24151, United States		02.08.2021 12:06:42 /-38891.1 Ft ALT 1001 Ft
GPS Location	5		GPS Location	6		
Field Station#	14141+25		Field Station#	14142+00		
Pic 5 Desc.	Routine maintenance. Replace ro fence which has reached effective		Pic 6 Desc.		enance. Replace as reached effec	

<b>AFE</b> 124300139		Date/Time 2/8/2021 12	e 2/8/2021 12:57 PM Report #						
		Pictures							
	Insert image here		Insert image here						
GPS Location		GPS Loca	tion						
Field Station#		Field Stat	ion#						
Pic 7 Desc.		Pic 8 De	sc.						
	Insert image here			nage here					
GPS Location		GPS Loca	tion						
Field Station#		Field Stat	ion#						
Pic 9 Desc.		Pic 10 De	esc.						
	Insert image here		Insert im	nage here					
GPS Location		GPS Loca	tion						
Field Station#		Field Stat	ion#						
Pic 11 Desc.		Pic 12 De	esc.						


<b>AFE</b> 124300139		Date/Time 2/8/2021 1	e 2/8/2021 12:57 PM Report #						
		Pictures							
	Insert image here		Insert image here						
GPS Location		GPS Loc	ation						
Field Station#		Field Sta	ation#						
Pic 13 Desc.		Pic 14 E	esc.						
	Insert image here			nage here					
GPS Location		GPS Loc							
Field Station#		Field Sta	ation#						
Pic 15 Desc.		Pic 16 E	esc.						
	Insert image here		Insert im	nage here					
GPS Location		GPS Loc	ation						
Field Station#		Field Sta	ation#	<u> </u>					
Pic 17 Desc.		Pic 18 E	Desc.						

Mour Mour	nta V	ain Valley		Visu	ual S	ite In	specti	on F	Repo	ort			
Project Nar	ne	H-600 Pipe	line Spread	I	Al	<b>E</b> 12430	0139	Sp	oread	H-600 P	Pipeline	Spread I	
Contract	or	Precision						Rep	ort #	19819			
Inspect	or	Ben Farme	er					Date/	/Time	2/8/202	1 2:49	PM	
Permit #	ТВІ	D		Inspection	Туре	VA SWPP	)	Statio	n Beg	i <b>n</b> 1537	70+62		
State	VA			Inspection	Area	Partial		Sta	tion Eı	<b>nd</b> 1548	80+67	7	
County	Pitt	sylvania		Gr	ound	Frozen			Temp	erature	(°F)	30.00	
Municipality	Cha	atham		We	ather	Sunny			Rain	Gauge	e (in)	0.50	
							Rain Ac	cumul	ation <sup>•</sup>	Time (d	lays)	0.00	
1. Are the appre	ove	d (stampe	d) E&S Pla	n and PCSM Pl	an pres	sent on si	te?					Yes	
2. Are there act			•						_	)		No	
3. Is Constructi				Permitting Coo					•	n set he	ina		
		•		nental Permittin			•				,ii ig	Yes	
4. E&S BMPs ( is required.)	(List	: BMPs and	d note if ins	talled and mair	itained	as per th	e plan. If o	correcti	ve acti	on is ne	eded,	a picture	
Εŧ	&S I	BMPs		Compliance Level		Correcti	ve Action			rective Frame		Date epaired	
Silt Fence (Filter	Fab	ric Fence)	C	Communication	P1 is d	egraded a	nd needs to	be rep	Addres	sed	2/8	/2021	
Cleanwater Diver	sion	Pipe	ļ	Acceptable									
Compost Filter So	ock		ļ	Acceptable									
Equipment Bridge	Э		ļ	Acceptable									
Rock Constructio	n Er	ntrance	A	Acceptable									
Vegetative Stabili	izati	on (Tempoi	ary) A	Acceptable									
Waterbar			ļ	Acceptable									
5. Site Conditi	ons	3											
Is an unauthoriz beyond defined a photo and imn	limi	ts of distur	bance resu	ılting from earth	disturl	oance act	ivity or inef	-				No	
Have inactive di	stur	bed areas	(stockpiles	s, final grade) be	een sta	bilized pe	r state req	uireme	nts?			Yes	
Are slopes 3:1 a	and	greater sta	abilized with	appropriate Bl	MPs as	per E&S	plans?					Yes	
Has a new slip/s	slide	been obs	erved? (If	yes, complete S	Slide R	eport Forr	m)					No	

<b>AFE</b> 124300139	Date/Tin	ne 2/8/2021 2:49 PM	Report # 198	319
6. PCSM BMPs (List BMPs and note if	installed and mai	ntained as per the plan. If cor	rective action is ne	eded, a
picture is required.)  PCSM BMPs	Compliance	Corrective Action	Corrective	Date
	Level		Time Frame	Repaired
			+	
	<u> </u>			<u> </u>
			+	
	<del>                                     </del>		+	
7. Identify all remedial measures that h	Lave been taken s	ince the previous inspection w		<u> </u>
Comments (Reference above questions	s as appropriate.)			
SWPPP Inspection (Sunny, 30 F) Rain Gauge= .5" 15370+62-15480+67				
-EI began inspection at Snowberry RdEI was accompanied by 2 laborers to addre-RCEs are in good condition at all road cross-P1 is degraded and needs to be replaced a-CFS is in good condition throughout this se-Equipment bridge ECDs in place and funct-Temporary waterbars and end treatments a-CWDs are in good condition and functioning-3rd party using MVP-PI-332.01 has rutted in	ssings. at 15393+83. Enviro ection. tioning at all stream/ are in good condition g throughout this se	onmental crew has corrected this in wetland crossings. In and functioning.	issue.	
<b>Note:</b> It is a condition of National Pollutional maintenance program be conducted to weekly basis and after each stormwater	provide for the op	eration and maintenance of all	II BMPs to be inspe	cted on a

inspection may result in permit suspension or the imposition of civil penalties. If supplemental monitoring is required

as part of a permit condition this form may be used to meet those monitoring requirements.



<b>AFE</b> 124300139	)	Date/Time	me 2/8/2021 2:49 PM Report #					
•		Pict	ures					
350 N 50 S 50 N 50 N 50 N 50 N 50 N 50 N	NE		W 300 NW 300 NB 60 E0  357°N (T) LAT: 36.912806 LON: -79.483633 ±32ft ▲ 848ft  16.1604.76 08 Feb 2024/11/45 10					
GPS Location	See photo		GPS Location	See photo				
Field Station#	15428+00		Field Station#	15460+76				
Pic 7 Desc.	Stockpiles remain stabilized.		Pic 8 Desc. CWDs are functioning as intended.					
◆ 45°NE (T) LAT: 36	911550 LON: -79.480819 ±9ft ▲ 898ft  OB Feb 2025, 11:47-22		Insert image here					
<b>GPS Location</b>	See photo		<b>GPS Location</b>					
Field Station#	15469+05		Field Station#					
Pic 9 Desc.	3rd party using MVP-PI-332.01.		Pic 10 Desc.					
	Insert image here			Insert ima	age here			
GPS Location			GPS Location					
Field Station#			Field Station#					
Pic 11 Desc.			Pic 12 Desc.					

<b>AFE</b> 124300139		Date/Time 2/8	2/8/2021 2:49 PM Report #					
		Pictur	res					
	Insert image here		Insert image here					
GPS Location		GI	PS Location					
Field Station#		Fi	ield Station#					
Pic 13 Desc.		P	Pic 14 Desc.					
	Insert image here		<u>,</u>	Insert im	age here			
GPS Location		GI	PS Location					
Field Station#		Fi	ield Station#					
Pic 15 Desc.		Р	Pic 16 Desc.					
	Insert image here			Insert im	age here			
GPS Location		GI	PS Location					
Field Station#		Fi	ield Station#		-	_		
Pic 17 Desc.		Р	Pic 18 Desc.					

Mour Mour	tain Valley		Visu	ıal S	Site I	ns	specti	on R	epc	ort		
Project Nar	<b>ne</b> H-600 Pi	peline Spread I		Al	F <b>E</b> 124	300	139	Spr	ead	H-600 Pipe	eline	Spread I
Contract	or Precision			•	•			Repo	ort#	19807		
Inspect	or Logan Bo	x						Date/T	/Time 2/8/2021 5:14 PM			PM
Permit #	TBD		Inspection	Туре	VA SW	PP		Station	n Beg	in 13670+	-00	
State	VA		Inspection	Area	Partial			Statio	on Er	nd 13748-	-30	
County	Franklin		Gr	ound	Wet			1	Гетр	erature (º	F)	42.00
Municipality	N/A		We	ather	Sunny				Rain	Gauge (i	n)	0.00
					•		Rain Ad	cumula	tion <sup>-</sup>	Γime (day	s)	0.00
1. Are the appre	oved (stamp	ed) E&S Plan	and PCSM Pla	an pres	sent on	site	∋?					Yes
2. Are there act (If yes, notify		-	of the limits of d Permitting Coo						ings?			No
<ul> <li>3. Is Construction sequence outlined in the construction notes of the E&amp;S plan set or PCSM plan set being followed? (If No, notify MVP Environmental Permitting Coordinator and explain in comments.)</li> <li>4. E&amp;S BMPs (List BMPs and note if installed and maintained as per the plan. If corrective action is needed, a</li> </ul>						Yes						
4. E&S BMPs ( is required.)	(List BMPs a	nd note if inst	alled and main	tained	as per	the	plan. If o	corrective	e actio	on is need	ed,	a picture
Εŧ	&S BMPs		Compliance Level		Corre	ctiv	e Action			rective Frame	R	Date epaired
Vegetative Stabili	ization (Perma	anent) A	cceptable									
Vegetative Stabili	ization (Temp	orary) A	cceptable									
Equipment Bridge	e	A	cceptable									
Compost Filter So	ock	A	cceptable									
Silt Fence (Filter	Fabric Fence	A	cceptable									
5. Site Conditi	ons											
Is an unauthoriz beyond defined a photo and imn	limits of dist	urbance resul	ting from earth	disturl	bance a	activ	ity or ine	-				No
Have inactive di	sturbed area	ıs (stockpiles,	, final grade) be	een sta	bilized	per	state req	uiremen	ts?			Yes
Are slopes 3:1 a					•							Yes
Has a new slip/s	slide been ob	served? (If y	es, complete S	Slide R	eport F	orm	1)					No

<b>AFE</b> 124300139	Date/Ti	me 2/8/2021 5:14 PM	Report # 198	307
6. PCSM BMPs (List BMPs and note if	installed and ma	intained as per the plan. If cor	rective action is ne	eded, a
picture is required.)				_
PCSM BMPs	Compliance Level	Corrective Action	Corrective Time Frame	Date Repaired
7. Identify all remedial measures that h	ave been taken s	since the previous inspection w	as conducted.	
Comments (Reference above questions	s as appropriate.	)		
The EI Traveled and inspected all ECDs thr	oughout the row, n	nonitored vegetation growth throug	ghout.	
Inspected all stream and wetland crossings,	, checked equipme	ent bridges and protection.		
Monitored RCEs and vegetation stabilization	n on spoil piles .			
Throughout today's inspections there were	no environmental is	ssues observed at the time of insp	ection.	
During today's inspection the EI monitored a for winter months.	areas of the row wh	nere hydro seed was previously a	oplied in efforts to sta	bilize the row

**Note:** It is a condition of National Pollutant Discharge Elimination System and Erosion and Sediment permits that a maintenance program be conducted to provide for the operation and maintenance of all BMPs to be inspected on a weekly basis and after each stormwater event. Please list in the space provided comments to note if repairs or replacement are needed or have been made for BMPs as a result of the inspection. Failure to conduct the required inspection may result in permit suspension or the imposition of civil penalties. If supplemental monitoring is required as part of a permit condition this form may be used to meet those monitoring requirements.

<b>AFE</b> 12430013	9 <b>D</b> a	ate/Time 2/8/2021 5:14 PM	1	Report #	
		Pictures			
	South West Elevation  ○ 47"NE (T) ○ 37.07515,-79.94078 ±7 m ▲ 310 m		South Wes  O 49*NE(1) ● 37.074993.	t Elevation 79.940827 ±10 m 🛦 ±10 m	
GPS Location	00000	GPS Location	00000		
Field Station#	13746+56	Field Station#	13746+00		
Pic 1 Desc.	The EI monitored areas of the row wh hydro seed was recently applied, no i observed at the time of inspection		Photo taken by seed applied.	y the EI showing ro	w after hydro
	© 101'E(T) ● 37.082887,-79.945851 ±6 m ▲ 323 m		O 142'SE (T) ● 37.08297	-79.945779 ±6 m ▲ 308 m	
GPS Location	0000	GPS Location	00000		
Field Station#	13704+90	Field Station#	13704+90		
Pic 3 Desc.	The EI monitored ECDs and equipme protection. No issues observed at the inspection.			vation photo facing inspection today.	downstream
	O 344*NW(77 ≥ 37/02204 .79/945709 ±3:m ▲ 311 m		West El ○ 102'E(T) ● 37.082911,	evation -79.945479 ±5 m ▲ 310 m	
GPS Location	00000	GPS Location	0000		
Field Station#	13704+90	Field Station#	13705+12		
Pic 5 Desc.	Stream observation photo facing upst during routine row inspection by the E		Photo showing issues observe	g temporary vegetated at the time of ins	tion area . No pection.

<b>AFE</b> 124300139		<b>Date/Time</b> 2/8/2021 5:14 PM		Report #				
		Pictures						
	Insert image here		Insert image here					
GPS Location		GPS Location						
Field Station#		Field Station#						
Pic 7 Desc.		Pic 8 Desc.						
	Insert image here		Insert im	age here				
GPS Location		GPS Location						
Field Station#		Field Station#						
Pic 9 Desc.		Pic 10 Desc.						
	Insert image here		Insert im	age here				
GPS Location		GPS Location						
Field Station#		Field Station#						
Pic 11 Desc.		Pic 12 Desc.						

<b>AFE</b> 124300139		<b>Date/Time</b> 2/8/2021 5:14 PM		Report #	
		Pictures			
	Insert image here		Insert im	age here	
GPS Location		GPS Location			
Field Station#		Field Station#			
Pic 13 Desc.		Pic 14 Desc.			
	Insert image here		Insert im	age here	
GPS Location		GPS Location			
Field Station#		Field Station#			
Pic 15 Desc.		Pic 16 Desc.			
	Insert image here		Insert im	age here	
GPS Location		GPS Location			
Field Station#		Field Station#			
Pic 17 Desc.		Pic 18 Desc.			

Mountain Valley Visual Site Inspection Report												
Project Nar	ne H-600 Pip	eline Spread I		Al	FE 1243	300	139	Spi	read	H-600 Pipe	eline	Spread I
Contract	or Precision				•			Repo	ort #	19840		
Inspector Justin Burch								Date/T	Γime	2/9/2021 8	:49	AM
Permit #	TBD		Inspection	Type VA SWPP			Station Begin 15063+85					
State	VA		Inspection	ion Area Full		Stati	on Er	nd 15142-	+66			
County	County Pittsylvania			ound	Wet			-	Temp	erature (	F)	58.00
Municipality	Chatham		We	Weather Sunny Rain Gauge (in)						in)	0.60	
Rain Accumula							tion <sup>-</sup>	Time (day	rs)	6.00		
1. Are the appro	oved (stampe	ed) E&S Plan	and PCSM Pla	an pres	sent on s	site	e?					Yes
2. Are there act (If yes, notify			f the limits of d Permitting Coo							)		No
3. Is Constructi followed? (If			ne construction ental Permittin								g	Yes
4. E&S BMPs ( is required.)	(List BMPs an	d note if insta	alled and main	tained	as per t	the	plan. If o	correctiv	e acti	on is need	led,	a picture
E	&S BMPs	(	Compliance Level		Correc	tiv	e Action			rective Frame	R	Date epaired
Waterbar End Tre	eatment	Ac	cceptable									
Compost Filter So	ock	Co	ommunication	Wildlife damage								
Equipment Bridge	e	Ac	cceptable									
Vegetative Stabili	ization (Perma	nent) Ad	cceptable									
Waterbar		Ac	cceptable									
Silt Fence (Reinfo	orced Filter Fal	oric Fence) Ad	cceptable									
5. Site Conditi		, .										
Is an unauthoriz beyond defined a photo and imn	limits of distu	rbance result	ting from earth	disturl	bance a	ctiv	ity or ine	-				No
Have inactive di	sturbed areas	s (stockpiles,	final grade) be	een sta	ıbilized p	er	state req	luiremen	nts?			Yes
Are slopes 3:1 a												Yes
Has a new slip/slide been observed? (If yes, complete Slide Report Form)										No		

pliance evel	Corrective Action	Corrective Time Frame	Date Repaired
	Corrective Action		
	Corrective Action		
evel		Time Frame	Repaired
			<del>                                     </del>
$\dashv$			
			-
en taken sin	ce the previous inspection	n was conducted.	
oropriate.)			
he EI on his in ected ECDs warea has rece abilization wa	nspection. One issue was su yere in compliance at the time eived two precipitation events as adequately established to	ubmitted for the punch lise of inspection. s totaling 0.60" of precipinhibit erosion.	st which was a
	he EI on his in ected ECDs warea has reconstant and a abilization wa	he EI on his inspection. One issue was sucted ECDs were in compliance at the time area has received two precipitation event abilization was adequately established to	163+85 to 15142+66 (Armstrong Road to Rock Creek Road). The he EI on his inspection. One issue was submitted for the punch list cted ECDs were in compliance at the time of inspection. For area has received two precipitation events totaling 0.60" of precipitation was adequately established to inhibit erosion. Itabilization was adequately established in areas that final cleanup

**Note:** It is a condition of National Pollutant Discharge Elimination System and Erosion and Sediment permits that a maintenance program be conducted to provide for the operation and maintenance of all BMPs to be inspected on a weekly basis and after each stormwater event. Please list in the space provided comments to note if repairs or replacement are needed or have been made for BMPs as a result of the inspection. Failure to conduct the required inspection may result in permit suspension or the imposition of civil penalties. If supplemental monitoring is required as part of a permit condition this form may be used to meet those monitoring requirements.



<b>AFE</b> 124300139		<b>Date/Time</b> 2/9/2021 8:49 AM		Report #	
		Pictures			
	Insert image here		Insert ima	age here	
GPS Location		GPS Location			
Field Station#		Field Station#			
Pic 7 Desc.		Pic 8 Desc.			
	Insert image here		Insert ima	age here	
GPS Location		GPS Location			
Field Station#		Field Station#			
Pic 9 Desc.		Pic 10 Desc.			
	Insert image here		Insert ima	age here	
GPS Location		GPS Location			
Field Station#		Field Station#			
Pic 11 Desc.		Pic 12 Desc.			

<b>AFE</b> 124300139		<b>Date/Time</b> 2/9/2021 8:49 AM		Report #	
		Pictures			
	Insert image here		age here		
GPS Location		GPS Location			
Field Station#		Field Station#			
Pic 13 Desc.		Pic 14 Desc.			
	Insert image here		Insert im	age here	
GPS Location		GPS Location			
Field Station#		Field Station#			
Pic 15 Desc.		Pic 16 Desc.			
	Insert image here		Insert im	age here	
GPS Location		GPS Location			
Field Station#		Field Station#			
Pic 17 Desc.		Pic 18 Desc.			

Mountain Valley Visual Site Inspection Report													
Project Nan	ne	H-600 Pipe	line Spread	П	Al	FE 124300	)139	Spre	ead	H-600 Pipe	eline	e Spread I	
Contract	or	Precision						Repo	rt#	19847			
Inspect	Inspector Charles Head							Date/Ti	ime	2/9/2021 1	0:51	I AM	
Permit #	ТВІ	D		Inspection	n Type VA SWPP Station Begin 14649			i <b>n</b> 14649-	-67	·67			
State	VA			Inspection Area Full					on En	<b>d</b> 14694-	<b>-77</b>		
County	Fra	nklin		Ground			Muddy			erature (º	F)	46.00	
Municipality	N/A	٨		We	Weather Sunny Rain Gauge (in)					n)	0.00		
							Rain Ac	cumulat	tion T	ime (day	s)	1.00	
1. Are the appro	ove	d (stampe	d) E&S Pla	n and PCSM P	an pre	sent on site	e?					Yes	
(If yes, notify	2. Are there activities occurring outside of the limits of disturbance shown on the plan drawings?  (If yes, notify the MVP Environmental Permitting Coordinator and explain in comments.)								No				
3. Is Construction followed? (If		•		the constructior nental Permittin			•		•	,	g	Yes	
4. E&S BMPs ( is required.)	List	: BMPs and	d note if ins	stalled and mair	ntained	as per the	e plan. If o	corrective	e actio	n is need	ed,	a picture	
E8	&S I	BMPs		Compliance Level		Corrective Action				rective Frame	R	Date epaired	
Compost Filter So	ock		,	Acceptable									
Equipment Bridge	)		,	Acceptable									
Rock Construction	n Er	ntrance	,	Acceptable									
Sensitive Resource	ce E	Buffer	,	Acceptable									
Sensitive Resource	ce S	Signage	,	Acceptable									
Silt Fence (Filter I	Fab	ric Fence)	,	Acceptable									
Erosion Control B	lanl	<b>ket</b>	,	Acceptable									
Vegetative Stabili	zati	on (Tempoi	rary) (	Communication	Repair	erosion, se	ed and sta	bilize					
Waterbar			ı	Acceptable									
5. Site Condition	ons	3											
Is an unauthorized beyond defined land imm	limi	ts of distur	bance resi	ulting from earth	n distur	bance acti	vity or inet	-				No	
Have inactive dis	stur	bed areas	(stockpile	s, final grade) b	een sta	abilized per	state req	uirement	ts?			Yes	
Are slopes 3:1 a	nd	greater sta	abilized wit	h appropriate Bl	MPs as	per E&S	plans?					Yes	
Has a new slip/s	lide	been obs	erved? (If	yes, complete \$	Slide R	eport Form	า)					No	

<b>AFE</b> 124300139	Date/1	Time 2/9/2021 10:51 AM	Report # 198	347
<ol><li>PCSM BMPs (List BMPs and note if picture is required.)</li></ol>	installed and n	naintained as per the plan. If corre	ctive action is nee	eded, a
PCSM BMPs	Compliance Level	Corrective Action	Corrective Time Frame	Date Repaired
7. Identify all remedial measures that h	ave been taker	In since the previous inspection was	s conducted.	
Comments (Reference above questions				
SWPPP inspection of Spread I. Inspection water bars, sumps, end treatments, CWDs, Seeding and stabilization practices are prog Streams running clean and clear of sedimer	stabilization and ressing. Contrac	seeding activities, and general ROW stor has addressed and continues to ac	conditions. BMPs lis	sted above.
<b>Note:</b> It is a condition of National Pollut	ant Diaghana - F	Timeination Contact and Exercises	d Coding and a	Year the second

MVP-34 REV 3 Page 2 of 5

maintenance program be conducted to provide for the operation and maintenance of all BMPs to be inspected on a weekly basis and after each stormwater event. Please list in the space provided comments to note if repairs or replacement are needed or have been made for BMPs as a result of the inspection. Failure to conduct the required inspection may result in permit suspension or the imposition of civil penalties. If supplemental monitoring is required

as part of a permit condition this form may be used to meet those monitoring requirements.



MVP-34 REV 3 Page 3 of 5

<b>AFE</b> 124300139		<b>Date/Time</b> 2/9/2021 10:51 A	e 2/9/2021 10:51 AM Report #				
		Pictures					
	Insert image here		Insert image here				
GPS Location		GPS Location					
Field Station#		Field Station#	!				
Pic 7 Desc.		Pic 8 Desc.					
	Insert image here		_	age here			
GPS Location		GPS Location					
Field Station#		Field Station#	!				
Pic 9 Desc.		Pic 10 Desc.					
	Insert image here		Insert im	age here			
GPS Location		GPS Location					
Field Station#		Field Station#	!		_		
Pic 11 Desc.		Pic 12 Desc.					

MVP-34 REV 3 Page 4 of 5

<b>AFE</b> 124300139		Date/Time 2/9/2021 10:51 Al	e 2/9/2021 10:51 AM Report #				
		<b>Pictures</b>					
	Insert image here		Insert im	age here			
GPS Location		GPS Location					
Field Station#		Field Station#					
Pic 13 Desc.		Pic 14 Desc.					
	Insert image here		Insert im	age here			
GPS Location		GPS Location					
Field Station#		Field Station#					
Pic 15 Desc.		Pic 16 Desc.					
	Insert image here		Insert im	age here			
GPS Location		GPS Location					
Field Station#		Field Station#					
Pic 17 Desc.		Pic 18 Desc.					

MVP-34 REV 3 Page 5 of 5

Mour Mour	ntain Valley		Visu	ıal S	Site I	ns	specti	on R	ерс	ort		
Project Nar	ne H-603 Pip	eline Spread I		Al	F <b>E</b> 124	300	139	Spi	read	H-603 Pipe	eline	Spread I
Contract	or Precision				•			Repo	ort #	19848		
Inspect	or John Whit	e						<b>Date/Time</b> 2/9/2021 11:16 AM			6 AM	
Permit #	TBD		Inspection	Туре	VA SWI	PP		Station	n Beg	in 00+00		
State	VA		Inspection	Area	Full			Stati	Station End 24+53			
County	Pittsylvania		Gr	ound	Wet				Temp	erature (	PF)	55.00
Municipality	Chatham		We	ather	Cloudy				Rain	Gauge (i	in)	0.70
							Rain Ad	cumula	tion <sup>-</sup>	Time (day	rs)	6.00
1. Are the approved (stamped) E&S Plan and PCSM Plan present on site?									Yes			
2. Are there activities occurring outside of the limits of disturbance shown on the plan drawings?  (If yes, notify the MVP Environmental Permitting Coordinator and explain in comments.)								No				
3. Is Construction sequence outlined in the construction notes of the E&S plan set or PCSM plan set being followed? (If No, notify MVP Environmental Permitting Coordinator and explain in comments.)								Yes				
4. E&S BMPs ( is required.)	(List BMPs an	d note if insta	alled and main	tained	as per	the	plan. If o	correctiv	e acti	on is need	led,	a picture
E	&S BMPs	C	Compliance Level		Correc	ctiv	e Action			rective Frame	R	Date epaired
Compost Filter So	ock	Ac	ceptable									
Housekeeping		Ac	ceptable									
Silt Fence (Filter	Fabric Fence)	Co	mmunication	Contractor repaired upon discovery		covery			2/9/	2021		
Sump Pit		Ac	ceptable									
Vegetative Stabili	ization (Tempo	rary) Ac	ceptable									
Waterbar		Ac	ceptable									
Waterbar End Tre	eatment	Ac	ceptable									
5. Site Conditi	ons										<u> </u>	
Is an unauthoriz beyond defined a photo and imn	limits of distu	rbance resulti	ing from earth	distur	bance a	ctiv	ity or ine	-				No
Have inactive disturbed areas (stockpiles, final grade) been stabilized per state requirements?								Yes				
Are slopes 3:1 a					•							Yes
Has a new slip/s	slide been ob	served? (If ye	es, complete S	Slide R	eport Fo	orm	1)					No

MVP-34 REV 3 Page 1 of 5

<b>AFE</b> 124300139	Date/Tir	me 2/9/2021 11:16 AM	Report # 198	48			
6. PCSM BMPs (List BMPs and note if	installed and ma	intained as per the plan. If corre	ective action is nee	eded, a			
picture is required.)  PCSM BMPs	Compliance Level	Corrective Action	Corrective Time Frame	Date Repaired			
	20101		Timo France	Ropanoa			
7. Identify all remedial measures that h	ave been taken s	since the previous inspection wa	s conducted.				
<u> </u>		·					
Comments (Reference above questions			arram, by the Central	-tar Othar			
Performed SWPPP Inspection on this line. It than that there were no issues to report at the	he time of Inspection	de identined and repaired upon disc on.	overy by the Contrac	ctor. Other			
<b>Note:</b> It is a condition of National Polluta maintenance program be conducted to	_						
naintenance program be conducted to provide for the operation and maintenance of all BMPs to be inspected on a veekly basis and after each stormwater event. Please list in the space provided comments to note if repairs or							

MVP-34 REV 3 Page 2 of 5

replacement are needed or have been made for BMPs as a result of the inspection. Failure to conduct the required inspection may result in permit suspension or the imposition of civil penalties. If supplemental monitoring is required

as part of a permit condition this form may be used to meet those monitoring requirements.

<b>AFE</b> 12430013	39	<b>Date/Time</b> 2/9/2021 11:16 A	M	Report #	
		Pictures			
	North West Elevation  0.116°SE (T) ● 36°50'4"N,79°20'32"W±1236ft ▲ 678ft		South Wes  0.22*NE (T) ● 35*49*33*N, 7	The second secon	
<b>GPS Location</b>	0	GPS Location	0		
Field Station#		Field Station#			
Pic 1 Desc.	Observing p1 that required mainter	Pic 2 Desc.	Observing the	p1 that the Con	tractor replaced.
	South West Elevation  ■ 61*NE (T) ■ 36*50'2'N, 79*20'26'W, ±49ft ■ 663ft		West El ○ 80°E (T) ○ 36°50'0°N, 7		
GPS Location	O	GPS Location	О		
Field Station#	6+00	Field Station#	8+00		
Pic 3 Desc.	Observing temporary stabilization,s end treatment	Pic 4 Desc.	Observing tem sump and end	nporary vegetation treatment.	on,water bar,
	Insert image here		Insert im	age here	
<b>GPS Location</b>		GPS Location			
Field Station#	:	Field Station#			
Pic 5 Desc.		Pic 6 Desc.			

MVP-34 REV 3 Page 3 of 5

<b>AFE</b> 124300139		Date/Time	2/9/2021 11:16 AN				
		Pict	ures				
	Insert image here		Insert image here				
GPS Location			<b>GPS Location</b>				
Field Station#			Field Station#				
Pic 7 Desc.			Pic 8 Desc.				
	Insert image here			Insert im	age here		
GPS Location			GPS Location				
Field Station#			Field Station#				
Pic 9 Desc.			Pic 10 Desc.				
	Insert image here			Insert im	age here		
GPS Location			<b>GPS Location</b>				
Field Station#			Field Station#				
Pic 11 Desc.			Pic 12 Desc.				

MVP-34 REV 3 Page 4 of 5

<b>AFE</b> 124300139		Date/Time 2	e 2/9/2021 11:16 AM Report #				
		Pictu	ıres				
	Insert image here			Insert im	age here		
GPS Location			GPS Location				
Field Station#			Field Station#				
Pic 13 Desc.			Pic 14 Desc.				
	Insert image here		,	Insert im	age here		
GPS Location		(	GPS Location				
Field Station#			Field Station#				
Pic 15 Desc.			Pic 16 Desc.				
	Insert image here			Insert im	age here		
GPS Location		(	GPS Location				
Field Station#			Field Station#			_	
Pic 17 Desc.			Pic 18 Desc.				

MVP-34 REV 3 Page 5 of 5

Mour Mour	nta V	in alley		Vis	ual S	Site	Ins	specti	on R	ерс	ort		
Project Nar	ne l	1-602 Pipe	eline Spread	П	Al	<b>FE</b> 12	24300	139	Spr	ead	H-602 Pipe	line	Spread I
Contract	or	Precision				•			Repo	ort #	19850		
Inspect	or	John White	)						Date/T	ime	2/9/2021 1	1:35	5 AM
Permit #	TBC	)		Inspection	Туре	VA SI	NPP		Station	n Beg	in 00+00		
State	VA			Inspection	n Area Full		Stati	Station End 19+25					
County	Pitts	sylvania		G	round	Wet			1	Гетр	erature (º	F)	55.00
Municipality	Cha	tham		W	eather	Cloud	ly			Rain	Gauge (i	n)	0.70
								Rain Ad	ccumula	tion	Time (day	s)	6.00
1. Are the appro	oved	l (stampe	d) E&S Pla	n and PCSM P	lan pre	sent o	n site	e?					Yes
2. Are there act (If yes, notify			-	of the limits of o						_	•		No
3. Is Construction sequence outlined in the construction notes of the E&S plan set or PCSM plan set being followed? (If No, notify MVP Environmental Permitting Coordinator and explain in comments.)							Yes						
4. E&S BMPs ( is required.)	LIST	BMPs and	note if in	stalled and mail	ntainea	as pe	r tne	plan. If (	corrective	e acti	on is need	ea,	a picture
, ,	&S B	MPs .		Compliance Level		Corre	ectiv	e Action		Corrective Time Frame R		R	Date epaired
Compost Filter So	ock			Acceptable									
Equipment Bridge	Э			Acceptable									
Housekeeping				Acceptable									
Sediment Filter L	og			Acceptable									
Sensitive Resour	ce Si	gnage		Acceptable									
Vegetative Stabili	izatio	n (Tempoi	rary)	Acceptable									
5. Site Conditi	ons				<u> </u>								
Is an unauthoriz beyond defined a photo and imn	limits	s of distur	bance res	ulting from eartl	h distur	bance	activ	ity or ine	-				No
Have inactive disturbed areas (stockpiles, final grade) been stabilized per state requirements?								Yes					
Are slopes 3:1 a	and g	reater sta	abilized wit	h appropriate B	MPs as	per E	&S p	olans?					Yes
Has a new slip/s	slide	been obs	erved? (If	yes, complete	Slide R	eport	Form	1)					No

MVP-34 REV 3 Page 1 of 5

<b>AFE</b> 124300139	Date/Tin	ne 2/9/2021 11:35 AM	Report # 19850		
<b>6. PCSM BMPs</b> (List BMPs and note if picture is required.)	installed and mai	ntained as per the plan. If corn	rective action is nee	eded, a	
PCSM BMPs	Compliance Level	Corrective Action	Corrective Time Frame	Date Repaired	
		_			
7. Identify all remedial measures that hat	ave been taken s	ince the previous inspection wa	as conducted.		
Comments (Reference above questions Performed SWPPP Inspection on this line. T					
<b>Note:</b> It is a condition of National Polluta maintenance program be conducted to p	provide for the op		BMPs to be inspec	cted on a	

MVP-34 REV 3 Page 2 of 5

replacement are needed or have been made for BMPs as a result of the inspection. Failure to conduct the required inspection may result in permit suspension or the imposition of civil penalties. If supplemental monitoring is required

as part of a permit condition this form may be used to meet those monitoring requirements.

<b>AFE</b> 12430013	9	<b>Date/Time</b> 2/9/2021 11:35	AM	Report #	
		Pictures			
	North Elevation O 197*S (1) ● 36*49*36*N, 79*21*3*W ±14740ft ▲ 615ft		COLUMN DESCRIPTION OF THE PARTY	e∨ation 79°20'38'W ±5462ft ▲ 634ft	
GPS Location	0	GPS Location	n 0		
Field Station#		Field Station			
Pic 1 Desc.	Observing temporary vegetation	Pic 2 Desc.	Observing ten	nporary vegetation	on and signage
	North Elevation  O 185°S (T) ● 36°49°45°N, 79°20°40°W ±200ft ▲ 623ft			at Elevation 79°20'40'W ±7896tt ▲ 625ft  625ft  625ft  625ft  625ft	
<b>GPS Location</b>	0	GPS Location	n 0		
Field Station#	12+65	Field Station	<b>#</b> 19+00		
Pic 3 Desc.	Observing equipment crossing an	Pic 4 Desc.	Observing ten	nporary stabiliza	tion and ECD's
	Insert image here		Insert im	age here	
GPS Location		GPS Location	1		
Field Station#		Field Station	#		
Pic 5 Desc.		Pic 6 Desc.			

MVP-34 REV 3 Page 3 of 5

<b>AFE</b> 124300139		<b>Date/Time</b> 2/9/2021 11:35 Al	e 2/9/2021 11:35 AM Report #				
		<b>Pictures</b>					
	Insert image here		Insert im	age here			
GPS Location		GPS Location					
Field Station#		Field Station#					
Pic 7 Desc.		Pic 8 Desc.					
	Insert image here		Insert im	age here			
GPS Location		GPS Location					
Field Station#		Field Station#					
Pic 9 Desc.		Pic 10 Desc.					
	Insert image here		Insert im	age here			
GPS Location		GPS Location					
Field Station#		Field Station#					
Pic 11 Desc.		Pic 12 Desc.					

MVP-34 REV 3 Page 4 of 5

<b>AFE</b> 124300139	)	<b>Date/Time</b> 2/9/2021 11:35 Al	М	Report #			
		<b>Pictures</b>					
	Insert image here		Insert image here  GPS Location				
GPS Location		GPS Location					
Field Station#		Field Station#					
Pic 13 Desc.		Pic 14 Desc.					
	Insert image here		Insert im	age here			
GPS Location		GPS Location					
Field Station#		Field Station#					
Pic 15 Desc.		Pic 16 Desc.					
	Insert image here		Insert im	age here			
GPS Location		GPS Location					
Field Station#		Field Station#					
Pic 17 Desc.		Pic 18 Desc.					

MVP-34 REV 3 Page 5 of 5

Mour Mour	ita V	ain Valley		Visu	ual S	Site Ins	specti	on F	Repo	ort			
Project Nan	ne	H-600 Pipe	line Spread	I	Al	FE 124300	0139	Sp	oread	H-600 Pipe	eline	Spread I	
Contract	or	Precision			•	•		Rep	ort #	19851			
Inspect	or	John White	)					Date/	Time	2/9/2021 1	1:43	3 AM	
Permit #	ТВІ	D		Inspection	Туре	VA SWPP		Statio	n Beg	j <b>in</b> 15947	+64		
State	VA			Inspection	Area	Full		Stat	tion E	nd 16027	+46		
County	Pitt	sylvania		Gr	ound	Wet			Temp	erature (	F)	55.00	
Municipality	Cha	atham		We	ather	Cloudy			Rair	Gauge (	in)	0.70	
							Rain Ac	cumul	ation	Time (day	/s)	6.00	
1. Are the approved (stamped) E&S Plan and PCSM Plan present on site?						Yes							
2. Are there act (If yes, notify			-	of the limits of c Permitting Coo					-	>		No	
3. Is Construction followed? (If		•		he construction nental Permittin							g	Yes	
4. E&S BMPs ( is required.)	(List	: BMPs and	d note if ins	talled and mair	ntained	as per the	e plan. If o	correcti	ve acti	on is need	led,	a picture	
E	&S I	BMPs		Compliance Level	Corrective Action			Corrective Time Frame R		Date Repaired			
Compost Filter So	ock		C	Communication	Contra	ctor repaire	ed upon dis	covery		2/9		9/2021	
Cleanwater Diver	sion	Pipe	A	acceptable									
Equipment Bridge	e		A	Acceptable									
Housekeeping			A	Acceptable									
Erosion Control B	Blank	ket	A	Acceptable									
Sediment Filter Lo	og		P	Acceptable									
Rock Filter			A	Acceptable									
Silt Fence (Filter	Fabi	ric Fence)	C	Communication	Contra	ctor is work	king on repa	airing					
Sensitive Resource	ce S	Signage	P	Acceptable									
5. Site Condition	ons	3											
Is an unauthoriz beyond defined a photo and imn	limi	ts of distur	bance resu	llting from earth	disturl	bance acti	vity or ine					No	
Have inactive di	stur	bed areas	(stockpiles	s, final grade) be	een sta	bilized pe	r state req	uireme	nts?			Yes	
Are slopes 3:1 a	ınd	greater sta	abilized with	appropriate BI	MPs as	per E&S	plans?					Yes	
Has a new slip/s	slide	been obs	erved? (If	yes, complete S	Slide R	eport Forn	n)					No	


MVP-34 REV 3 Page 1 of 5

<b>AFE</b> 124300139	Date/Tir	me 2/9/2021 11:43 AM	Report # 198	51
6. PCSM BMPs (List BMPs and note if	installed and ma	intained as per the plan. If corre	ective action is nee	eded, a
picture is required.)  PCSM BMPs	Compliance Level	Corrective Action	Corrective Time Frame	Date Repaired
	2010.		Timo Tramo	Nopulica
7. Identify all remedial measures that h	ave been taken s	since the previous inspection wa	s conducted.	
<u> </u>		•		
Comments (Reference above questions			sh list Thoro wore is	20100
Performed SWPPP Inspection on this sectic identified and repaired upon discovery by the				
<b>Note:</b> It is a condition of National Polluta maintenance program be conducted to	_		·	
weekly basis and after each stormwater				

MVP-34 REV 3 Page 2 of 5

replacement are needed or have been made for BMPs as a result of the inspection. Failure to conduct the required inspection may result in permit suspension or the imposition of civil penalties. If supplemental monitoring is required

as part of a permit condition this form may be used to meet those monitoring requirements.



MVP-34 REV 3 Page 3 of 5



MVP-34 REV 3 Page 4 of 5

<b>AFE</b> 124300139	)	Date/Time 2/9/2021 11:43 Al	М	Report #			
		<b>Pictures</b>					
	Insert image here		Insert image here				
GPS Location		GPS Location					
Field Station#		Field Station#					
Pic 13 Desc.		Pic 14 Desc.					
	Insert image here		Insert im	age here			
GPS Location		GPS Location					
Field Station#		Field Station#					
Pic 15 Desc.		Pic 16 Desc.					
	Insert image here		Insert im	age here			
GPS Location		GPS Location					
Field Station#		Field Station#			_		
Pic 17 Desc.		Pic 18 Desc.					

MVP-34 REV 3 Page 5 of 5

Moun	V	ain Valley		Visu	ual S	Site Ins	specti	on Re	еро	rt		
Project Nan	ne	H-600 Pipe	eline Spread		Al	FE 124300	)139	Spr	ead	H-600 Pipe	eline	Spread I
Contract	or	Precision				•		Repo	ort #	19856		
Inspect	or	Glenn Mike	e Renfro					Date/T	ime	2/9/2021 1	:58	PM
Permit #	ТВІ	D		Inspection	Туре	VA SWPP		Station	Beg	in 0000+0	00	
State	VA			Inspection	Area	Full		Statio	on En	o000+0	00	
County	Fra	nklin		Gr	round	Wet		Т	Гетр	erature (º	F)	58.00
Municipality	N/A	١		We	ather	Cloudy			Rain	Gauge (i	n)	0.50
				•		•	Rain Ac	cumula	tion 1	Time (day	s)	6.00
1. Are the appro	ove	d (stampe	d) E&S Pla	n and PCSM Pl	an pre	sent on sit	e?					Yes
2. Are there act (If yes, notify			•	of the limits of c Permitting Coo					ings?			No
,	No,	notify MV	P Environn	nental Permittin	g Coor	dinator and	d explain i	in comme	ents.)	·	_	Yes
<ol><li>E&amp;S BMPs ( is required.)</li></ol>	List	: BMPs and	d note if ins	stalled and mair	ntained	as per the	e plan. If c	corrective	e actio	on is need	ed,	a picture
. ,	&S I	BMPs		Compliance Level		Correctiv	e Action			rective Frame	R	Date epaired
Compost Filter So	ock		,	Acceptable								
Housekeeping			,	Acceptable								
Rock Construction	n Er	ntrance	,	Acceptable								
Secondary Conta	inm	ent		Communication	Contai	nment at M	VP-LY-032	!				
Other - Explain in	Co	mments	(	Communication	CFS at	t catch basi	ns require ı	main.				
5. Site Condition	ons	3	<u> </u>									
Is an unauthorize beyond defined a photo and imm	limi	ts of distu	bance resu	ulting from earth	n distur	bance acti	vity or inef	-				No
Have inactive dis	stur	bed areas	(stockpile:	s, final grade) be	een sta	ıbilized pei	r state req	uirement	ts?			N/A
Are slopes 3:1 a						•						N/A
Has a new slip/s	lide	been obs	erved? (If	yes, complete S	Slide R	eport Form	n)					No

MVP-34 REV 3 Page 1 of 5

<ol><li>PCSM BMPs (List BMPs and note if picture is required.)</li></ol>	installed and ma	nintained as per the plan. If correc	ctive action is ne	eded, a
PCSM BMPs	Compliance Level	Corrective Action	Corrective Time Frame	Date Repaired

**Date/Time** 2/9/2021 1:58 PM

Report # 19856

Identify all remedial measures that have been taken since the previous inspection was conducted.

## **Comments** (Reference above questions as appropriate.)

- Performed SWPPP inspections on Spread I Laydown yards MVP-LY-045, MVP-LY-046, MVP-LY-032, MVP-LY-033 and MVP-ANC-006 in Rock Mount, Va.
- The site conditions at the time of inspection were wet.
- The locations received.50" of rainfall since the last inspection.
- All perimeter ECD's were inspected and no issues were found.
- The inlet protection for the catch basin drains at LY-046 were in good condition. The catch basins at MVP-LY-033 and MVP-ANC-006 require maintenance. (See pics 5,6,and 7)
- All secondary containment structures at yards 045, 046, and 006 were found to be in good condition. The secondary containment structure for the light plant near the entrance of MVP-LY-032 requires maintenance (See pic 4).
- The RCE's were in acceptable condition.

**AFE** 124300139

- There were no equipment oil leaks observed at any location at the time of inspection.
- All issues observed during the inspection have been placed on the punch list for the contractor to address.

**Note:** It is a condition of National Pollutant Discharge Elimination System and Erosion and Sediment permits that a maintenance program be conducted to provide for the operation and maintenance of all BMPs to be inspected on a weekly basis and after each stormwater event. Please list in the space provided comments to note if repairs or replacement are needed or have been made for BMPs as a result of the inspection. Failure to conduct the required inspection may result in permit suspension or the imposition of civil penalties. If supplemental monitoring is required as part of a permit condition this form may be used to meet those monitoring requirements.

MVP-34 REV 3 Page 2 of 5

<b>AFE</b> 12430013	9	Date/Time 2/	:/9/2021 1:58 PM	Report #
		Pictu	res	
◆ 149°	SE S S S S S S S S S S S S S S S S S S	ft	NE 69 132°C	E S SV SE (T)
GPS Location	00000000000	G	GPS Location	0000000000
Field Station#	0000+00	F	Field Station#	0000+00
Pic 1 Desc.	secondary containment structure MVP-LY-046 in good condition.		Pic 2 Desc.	Inlet protection for catch basin on south end of MVP-LY-046 in acceptable condition.
	240 270 300 300 300 300 300 300 300 300 300 3	1530.51	0.89%	E (T)
GPS Location	00000000000	G	GPS Location	00000000000
Field Station#			Field Station#	
Pic 3 Desc.	Secondary containment structure perimeter ECD's in good condition northwest corner of MVP-LY-045		Pic 4 Desc.	secondary containment liner need maintenance near entrance to MVP-LY-032
				NW 350 NE 60 E S(T) ③ 36°57′11″N, 79°52′43″W±13ft ▲ 1200ft
GPS Location	00000000000	G	GPS Location	000000000
Field Station#	0000+00	F	Field Station#	0000+00
Pic 5 Desc.	Inlet protection for catch basin at requires maintenance.		Pic 6 Desc.	Inlet protection for catch basin at MVP-ANC-006 requires maintenance.

MVP-34 REV 3 Page 3 of 5

<b>AFE</b> 124300139	9	Date/Time	2/9/2021 1:58 PM		Report #	
		Pict	ures			
NW 330 0 0 0 0 0 0 0 0 0 0 0 0 0 0 0 0 0	NE 60 E 120 S 57'12"N, 79°52'41"W ±13ft ▲ 1209ft  D3 Eab 2021, 1548:28	Insert image here				
GPS Location	0000000000		GPS Location			
Field Station#			Field Station#			
Pic 7 Desc.	Inlet protection for second catch MVP-ANC-006 requires maintena	basin at ance.	Pic 8 Desc.			
	Insert image here			Insert im	age here	
GPS Location			GPS Location			
Field Station#			Field Station#			
Pic 9 Desc.			Pic 10 Desc.			
	Insert image here			Insert im	age here	
<b>GPS Location</b>			GPS Location			
Field Station#			Field Station#			
Pic 11 Desc.			Pic 12 Desc.			

MVP-34 REV 3 Page 4 of 5

<b>AFE</b> 124300139		<b>Date/Time</b> 2/9/2021 1:58	PM	Report #			
		Pictures					
	Insert image here		Insert image here				
GPS Location		GPS Location	on				
Field Station#		Field Statio	n#				
Pic 13 Desc.		Pic 14 Desc	<b>.</b> .				
	Insert image here			nage here			
GPS Location		GPS Location					
Field Station#		Field Statio	n#				
Pic 15 Desc.		Pic 16 Desc	<b>:.</b>				
	Insert image here		Insert im	nage here			
GPS Location		GPS Location	on				
Field Station#		Field Statio	n#				
Pic 17 Desc.		Pic 18 Desc	÷.				

MVP-34 REV 3 Page 5 of 5

Mour Mour	tain Valley	, c	Visu	ıal S	Site I	ns	specti	on R	epc	ort		
Project Nar	<b>ne</b> H-600 Pip	peline Spread I		Al	F <b>E</b> 124	1300	139	Spr	ead	H-600 Pipe	eline	Spread I
Contract	or Precision			•				Repo	ort#	19846		
Inspect	or Logan Bo	x						Date/T	ime	2/9/2021 4	:24	PM
Permit #	TBD		Inspection	Туре	VA SW	/PP		Station	n Beg	in 13748-	⊦30	
State	VA		Inspection	Area	Partial			Statio	on Er	nd 13853	<del>-</del> 45	
County	Franklin		Gr	ound	Muddy			1	Гетр	erature (º	F)	57.00
Municipality	N/A		We	ather	Sunny				Rain	Gauge (i	n)	0.00
			•		•		Rain Ad	cumula	tion <sup>-</sup>	Γime (day	s)	0.00
1. Are the appro	oved (stamp	ed) E&S Plan	and PCSM Pla	an pre	sent on	site	e?					Yes
2. Are there act (If yes, notify		•	f the limits of d Permitting Coo						rings?			No
3. Is Constructi followed? (If	•		ne construction ental Permittino				•		•	•	g	Yes
4. E&S BMPs ( is required.)	(List BMPs aı			tained	as per	the	plan. If o	corrective	e actio	on is need	ed,	a picture
E	&S BMPs		Compliance Level		Corre	ctiv	e Action			rective Frame	R	Date epaired
Silt Fence (Filter	Fabric Fence)	Co	ommunication									
Erosion Control E	Blanket	Ac	cceptable									
Waterbar		Ac	cceptable									
Vegetative Stabili	ization (Temp	orary) Ad	cceptable									
Compost Filter So	ock	Ac	cceptable									
Equipment Bridge	9	Ac	cceptable									
5. Site Conditi												
Is an unauthoriz beyond defined a photo and imn	limits of dist	urbance result	ting from earth	distur	bance a	activ	ity or ine	-				No
Have inactive di	sturbed area	ıs (stockpiles,	final grade) be	een sta	bilized	per	state req	uiremen	ts?			Yes
Are slopes 3:1 a	-				-							Yes
Has a new slip/s	slide been ob	served? (If y	es, complete S	Slide R	eport F	orm	1)					No

MVP-34 REV 3 Page 1 of 5

<b>AFE</b> 124300139	Date/Tir	me 2/9/2021 4:24 PM	Report # 198	346					
6. PCSM BMPs (List BMPs and note if	installed and ma	intained as per the plan. If corre	ctive action is nee	eded, a					
picture is required.)  PCSM BMPs	Compliance	Corrective Action	Corrective	Date					
	Level		Time Frame	Repaired					
7. Identify all remedial measures that h	ave been taken s	since the previous inspection was	conducted.						
Comments (Reference above questions	as appropriate.	)							
The El Traveled and inspected all ECDs thr	oughout the row, n	nonitored vegetation growth througho	out.						
Inspected all stream and wetland crossings,	, checked equipme	ent bridges and protection.							
Monitored RCEs and vegetation stabilization	n on spoil piles .								
Throughout today's inspections the noticed Documented and sent in to be added to the		nd large sump pit and access rd FR-3	00 was blown dow	n,					
S-C14 stream buffer fence at STA# 13834+ El Documented and sent in to be added to t			er sections of P1 in	2 areas, the					
Note: It is a condition of National Polluta	ant Discharge Eli	mination System and Erosion and	d Sediment perm	its that a					

as part of a permit condition this form may be used to meet those monitoring requirements.

maintenance program be conducted to provide for the operation and maintenance of all BMPs to be inspected on a weekly basis and after each stormwater event. Please list in the space provided comments to note if repairs or replacement are needed or have been made for BMPs as a result of the inspection. Failure to conduct the required inspection may result in permit suspension or the imposition of civil penalties. If supplemental monitoring is required

MVP-34 REV 3 Page 2 of 5

<b>AFE</b> 124300139	9 [	Date/Time	2/9/2021 4:24 PM		Report #	
		Pict	ures			
	South East Elevation  ○ 342*NW (T) ● 37.069846,-79.932832 ±8 m ▲ \$11 m			South E. 0.15'N (T) 0.37.063823.		
<b>GPS Location</b>	000000		<b>GPS Location</b>	00000		
Field Station#			Field Station#	13834+70		
Pic 1 Desc.	Safety fence around large sump pit maintenance, stake blown over duri wind, added to the punch list for rep	ing high	Pic 2 Desc.	damage , EI D	aintenance due t ocumented and unch list for repa	sent in to be
	South Elevation © 10 N (1) ● 37 063769 - 79 922133 ±7 m ● 304 m			North El ○ 184'S (T) ○ 37.063822,		
<b>GPS Location</b>	00000		<b>GPS Location</b>	00000		
Field Station#	13834+70		Field Station#	13830+00		
Pic 3 Desc.	P1 requires maintenance due to wild damage, El Documented and sent added to the punch list for repairs.		Pic 4 Desc.	Row photo tak crossing show on hill side.	en by the EI up I ing water bars a	nill from stream nd stabilization
	West Elevation  ● 100°E (T) ● 37.064246 - 79.922073 ±8 m ▲ 324 m			West El ● 103°E (T) ● 37.069844,		
<b>GPS Location</b>	00000		<b>GPS Location</b>	000000		
Field Station#	13828+72		Field Station#	13787+23		
Pic 5 Desc.	El monitored erosion control blanke end treatment during routine inspec		Pic 6 Desc.	side stabilized	owing water bars , no environment ne of inspection	in place, hill al issues

MVP-34 REV 3 Page 3 of 5

<b>AFE</b> 124300139		<b>Date/Time</b> 2/9/2021 4:24 PM	2/9/2021 4:24 PM Report #		
		Pictures			
	Insert image here		Insert im	age here	
GPS Location		GPS Location			
Field Station#		Field Station#			
Pic 7 Desc.		Pic 8 Desc.			
	Insert image here		Insert im	age here	
GPS Location		GPS Location			
Field Station#		Field Station#			
Pic 9 Desc.		Pic 10 Desc.			
	Insert image here		Insert im	age here	
GPS Location		GPS Location			
Field Station#		Field Station#			
Pic 11 Desc.		Pic 12 Desc.			

MVP-34 REV 3 Page 4 of 5

<b>AFE</b> 124300139		<b>Date/Time</b> 2/9/2021 4:24 PM	Л	Report #	
		Pictures			
	Insert image here		Insert im	age here	
GPS Location		GPS Location			
Field Station#		Field Station#	!		
Pic 13 Desc.		Pic 14 Desc.			
	Insert image here			age here	
GPS Location		GPS Location			
Field Station#		Field Station#	!		
Pic 15 Desc.		Pic 16 Desc.			
	Insert image here		Insert im	age here	
GPS Location		GPS Location			
Field Station#		Field Station#	!		
Pic 17 Desc.		Pic 18 Desc.			

MVP-34 REV 3 Page 5 of 5

Mour Mour	nta V	ain Valley		Visı	ual S	Site Ins	specti	on Re	epo	rt		
Project Nar	ne	H-600 Pipe	line Spread	11	Al	FE 124300	0139	Spre	ead	H-600 Pipe	line	Spread I
Contract	or	Precision				•		Report # 19868				
Inspect	or	Ben Farme	er					Date/Ti	me	2/9/2021 7:	:42 I	PM
Permit #	Permit # TBD Inspection Type VA SWPP			Station	Beg	in 15480+	-67					
State	VA			Inspection	Area	Partial		Station End 15584+23			-23	
County	Pitt	sylvania		Gı	ound	Damp		Temperature (°F)				45.00
Municipality	Cha	atham		We	ather	Sunny			Rain	Gauge (i	n)	0.00
				•		•	Rain Ac	cumulat	ion 1	Γime (day	s)	0.00
1. Are the appr	ove	d (stampe	d) E&S Pla	an and PCSM Pl	an pre	sent on sit	e?					Yes
			-	of the limits of o					ngs?			No
				the construction mental Permittin							)	Yes
4. E&S BMPs ( is required.)	(List	: BMPs and	d note if in	stalled and mair	ntained	as per the	e plan. If o	corrective	actio	on is need	ed,	a picture
E	&S I	BMPs		Compliance Level		Correctiv	e Action		Corrective Time Frame		R	Date epaired
Silt Fence (Filter	Fab	ric Fence)		Communication	P1 is d	legraded al	ong stream	buffer				
Equipment Bridge	Э			Acceptable								
Rock Constructio	n Er	ntrance		Acceptable								
Slope Drain Pipe				Acceptable								
5. Site Conditi	ons	3										
Is an unauthoriz beyond defined a photo and imn	limi	ts of distur	bance res	ulting from earth	disturl	bance acti	vity or inet	-				No
Have inactive di	stur	bed areas	(stockpile	s, final grade) be	een sta	abilized pe	r state req	uirements	s?			Yes
Are slopes 3:1 a												Yes
Has a new slip/s	slide	been obs	erved? (If	yes, complete \$	Slide R	eport Forn	n)					No

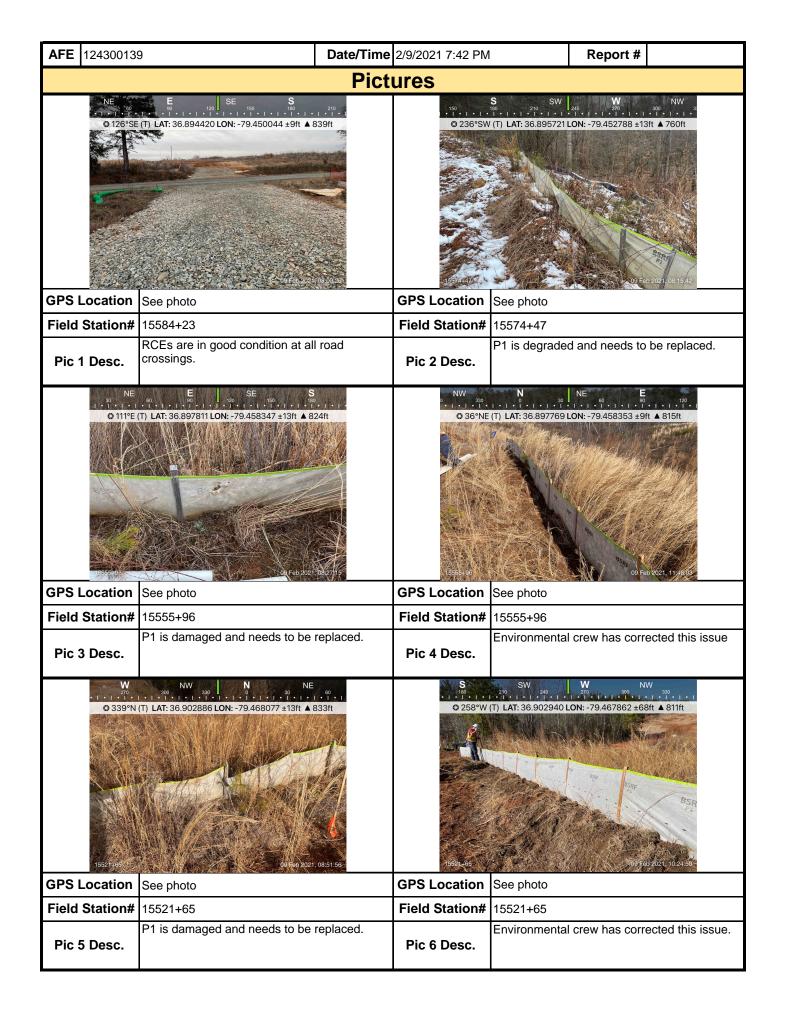
MVP-34 REV 3 Page 1 of 5

<b>AFE</b> 124300139	Date/T	<b>Date/Time</b> 2/9/2021 7:42 PM <b>Report #</b> 19868							
<ol><li>PCSM BMPs (List BMPs and note if picture is required.)</li></ol>	installed and m	naintained as per the plan. If co	rrective action is ne	eded, a					
PCSM BMPs	Compliance Level	Corrective Action	Corrective Time Frame	Date Repaired					
7. Identify all remedial measures that h	ave been taken	In since the previous inspection v	vas conducted.						
Comments (Reference above questions	s as appropriate	2.)							
SWPPP Inspection (Sunny, 45 F) Rain Gauge= 0.0" 15480+67-15584+23									
-EI began inspection at Anderson Mill RdEI was accompanied by 2 laborers to address issues as they were discoveredRCEs are in good condition at all road crossingsSlope drain is in good condition and functioning at 15575+67P1 is degraded and needs to be replaced at 15574+47CFS is in good condition throughout this sectionEquipment bridge ECDs in place and functioning at all stream/wetland crossingsTemporary waterbars and end treatments are in good condition and functioningCWDs are in good condition and functioning throughout this section3rd party continuing to dump material at Climax Rd. RCE.									
*Issues identified in the field have been add	*Issues identified in the field have been added to the punch list to be addressed by the contractor.								
Note: It is a condition of National Pollut	ant Discharge F	Elimination System and Erosion	and Sadiment norm	ite that a					

weekly basis and after each stormwater event. Please list in the space provided comments to note if repairs or replacement are needed or have been made for BMPs as a result of the inspection. Failure to conduct the required inspection may result in permit suspension or the imposition of civil penalties. If supplemental monitoring is required as part of a permit condition this form may be used to meet those monitoring requirements.

maintenance program be conducted to provide for the operation and maintenance of all BMPs to be inspected on a

MVP-34 REV 3 Page 2 of 5



MVP-34 REV 3 Page 3 of 5

<b>AFE</b> 124300139	Date/T	ime 2/9/2021 7:42 PN	e 2/9/2021 7:42 PM Report #						
	Р	ictures	ıres						
·   •   •   •   •   •   •	N NE 50 NE	\$W W 210 W 270 W (T) LAT: 30	NW 330 5.899173 LON: -79.46	N 30					
GPS Location	See photo	GPS Location	See photo						
Field Station#	15575+67	Field Station#	Field Station# 15541+00						
Pic 7 Desc.	Slope drain is in good condition and functioning.	Pic 8 Desc.	Equipment bric functioning.	dge ECDs are ir	n place and				
GPS Location Field Station#  Pic 9 Desc.		GPS Location Field Station#		03 Feb 2021, 09 03 05	Rd.				
	Insert image here		Insert ima	age here					
<b>GPS Location</b>		GPS Location							
Field Station#		Field Station#							
Pic 11 Desc.		Pic 12 Desc.							

MVP-34 REV 3 Page 4 of 5

<b>AFE</b> 124300139	)	<b>Date/Time</b> 2/9/2021 7:42 PM		Report #	
		<b>Pictures</b>			
	Insert image here		Insert im	age here	
GPS Location		GPS Location			
Field Station#		Field Station#			
Pic 13 Desc.		Pic 14 Desc.			
	Insert image here		Insert im	age here	
GPS Location		GPS Location			
Field Station#		Field Station#			
Pic 15 Desc.		Pic 16 Desc.			
	Insert image here		Insert im	age here	
GPS Location		GPS Location			
Field Station#		Field Station#			
Pic 17 Desc.		Pic 18 Desc.			

MVP-34 REV 3 Page 5 of 5

Moun	ita V	ain alley		Visu	ıal S	ite In	specti	on F	Repo	ort		
Project Nan	ne	H-600 Pipe	line Spread	I	AF	E 12430	0139	Sp	oread	H-600 Pip	eline	Spread I
Contract	or	Precision			•			Rep	ort #	19829		
Inspect	or	Ben Dave	nport					<b>Date/Time</b> 2/9/2021 9:24 PM				PM
Permit #	TBI	)		Inspection	Туре	VA SWPF	)	Static	n Beg	<b>in</b> 14171	+36	
State	VA			Inspection	pection Area Partial			Station End 14358+11				
County	Fra	nklin		Gr	round Muddy			Temperature (°F)			54.00	
Municipality	N/A			We	Veather Sunny Rain Gauge (in)			in)	0.00			
							Rain Ac	cumul	ation	Time (da	ys)	0.00
1. Are the appro	ove	d (stampe	d) E&S Pla	n and PCSM Pl	an pres	ent on si	te?					Yes
2. Are there act			•						_	)		No
				Permitting Coo					•	n aat bain		
3. Is Construction followed? (If		•		nental Permittin					•		ig	Yes
4. E&S BMPs ( is required.)	List	BMPs and	I note if ins	stalled and main	itained	as per th	e plan. If c	correcti	ve acti	on is need	ded,	a picture
E8	&S E	BMPs		Compliance Level		Correcti	ve Action		Corrective Time Frame		R	Date epaired
Silt Fence (Filter I	Fabr	ic Fence)	C	Communication	Routine	e maintena	ance. Cattle	damag	48 Hou	ırs		
Silt Fence (Filter I	Fabr	ic Fence)	C	Communication	Routine	e maintena	ance. Replac	ce row	24 Hou	ırs		
Compost Filter So	ock		ļ	Acceptable								
Equipment Bridge	)		ļ	Acceptable								
											_	
											-	
5. Site Condition	onc											
			(euch oo o	adiment grovel	oil Ur	nD fluid a	ato ) occurr	ing to ::	vatoro	wotlanda	0"	
Is an unauthoriz beyond defined a photo and imm	limit	s of distur	bance resu	ulting from earth	distur	ance act	ivity or inef	-				No
Have inactive dis	stur	bed areas	(stockpiles	s, final grade) be	een sta	bilized pe	er state req	uireme	nts?			Yes
Are slopes 3:1 a	ınd (	greater sta	abilized with	n appropriate Bl	MPs as	per E&S	plans?					Yes
Has a new slip/s	lide	been obs	erved? (If	yes, complete S	Slide R	eport For	m)					No

MVP-34 REV 3 Page 1 of 5

<b>AFE</b> 124300139	<b>Date/Time</b> 2/9/2021 9:24 PM <b>Report #</b> 19829							
6. PCSM BMPs (List BMPs and note if	installed and ma	intained as per the plan. If corr	ective action is ne	eded, a				
picture is required.)								
PCSM BMPs	Compliance Level Corrective Action Corrective			Date Repaired				
	Lovo.		Tillio I Taille	Поринои				
			†					
7. Identify all remedial measures that h	ave been taken s	since the previous inspection wa	is conducted.	•				
Comments (Reference above questions	as appropriate.	)						
-Available for work		,						
-Received instruction from Lead EI for daily -Performed SWPPP inspection on portion or	tasks f M//P Spread I se	ction						
-Inspection covered area between station#	14171+36-14311+		ew Rd)					
<ul> <li>-Sunny with muddy ground conditions during</li> <li>-Met with environmental crew at Farm View</li> </ul>								
-Perimeter controls and ECD's were inspect	ted; multiple issues		: المراجعة					
<ul> <li>Inspection observed condition of water bars</li> <li>Inspection observed condition of RCEs, cult</li> </ul>	lverts, and access	roads; no issues identified	dentilled					
-Multiple environmental/maintenance issues	identified and add	led to punch list						
Note: It is a condition of National Polluta	_							
maintenance program be conducted to weekly basis and after each stormwater			· ·					
weekly basis and after each stormwater event. Please list in the space provided comments to note if repairs or replacement are needed or have been made for BMPs as a result of the inspection. Failure to conduct the required								

MVP-34 REV 3 Page 2 of 5

inspection may result in permit suspension or the imposition of civil penalties. If supplemental monitoring is required

as part of a permit condition this form may be used to meet those monitoring requirements.

<b>AFE</b> 12430013	9	Date/Time	2/9/2021 9:24 PM		Report #	
		Pict	ures			
	37237 N 734839 W 1345E COURSE 110 GPS 955 Greenwy RG (Idah Hill, WA 26092, United States 20202021 113927 Your 9758.8 Pt ALT 1009 Pt			41" W 280"W COURSE 12 VA 24151, United States		02.09.2021 14:04:51 cur +/-48.4 Ft ALT 981 Ft
<b>GPS Location</b>	1		<b>GPS Location</b>	2		
Field Station#			Field Station#			
Pic 1 Desc.	Routine maintenance. Replace di silt fence from cattle damage.	amaged P1	Pic 2 Desc.		Multiple holes in	e entire row of a fabric at
		09.2021 11:36:56 34.5 Ft ALT 1066 Ft		55" W 338*NW COURSE 3 A 24092, United States		02.09.2021 11:52:48 cur +/-76.6 Ft ALT 1003 Ft
GPS Location	3		GPS Location	4		
Field Station#	14308+00		Field Station#	14285+00		
Pic 3 Desc.	Multiple bare or lightly vegetated ROW that will be aerially seeded/		Pic 4 Desc.	Multiple bare on ROW that will	or lightly vegeta be aerially seed	ted areas along ded/stabilized.
		.09.2021 14:11:21 42.5 Ft ALT 982 Ft	37 334" N 79 50 3175 Booker T Washington Hv	127" W 111°E COURSE 18 ry, Rocky Mount, VA 2415		02.09.2021 14:14:26 cur +/-54.1 Ft ALT 992 Ft
<b>GPS Location</b>	5		<b>GPS Location</b>	6		
Field Station#			Field Station#	14190+14		
Pic 5 Desc.	Multiple bare or lightly vegetated ROW that will be aerially seeded/		Pic 6 Desc.		dge and surrou tional at strean	

<b>AFE</b> 124300139		Date/Time 2/9	/9/2021 9:24 PM		Report #	
		Pictu	res			
	Insert image here			Insert im	age here	
GPS Location		G	PS Location			
Field Station#		F	ield Station#			
Pic 7 Desc.			Pic 8 Desc.			
	Insert image here		<b>,</b>	Insert im	age here	
GPS Location		G	PS Location			
Field Station#		F	ield Station#			
Pic 9 Desc.		F	Pic 10 Desc.			
	Insert image here			Insert im	age here	
GPS Location		G	SPS Location			
Field Station#		F	ield Station#		-	
Pic 11 Desc.		F	Pic 12 Desc.			

<b>AFE</b> 124300139		<b>Date/Time</b> 2/9/2021 9:24 PM		Report #	
		Pictures			
	Insert image here		Insert im	age here	
GPS Location		GPS Location			
Field Station#		Field Station#			
Pic 13 Desc.		Pic 14 Desc.			
	Insert image here		Insert im	age here	
GPS Location		GPS Location			
Field Station#		Field Station#			
Pic 15 Desc.		Pic 16 Desc.			
	Insert image here		Insert im	age here	
GPS Location		GPS Location			
Field Station#		Field Station#			
Pic 17 Desc.		Pic 18 Desc.			

Mour Mour	tain Valle	<b>Y</b>		Visu	ıal S	Site	e Ins	specti	on R	Repo	ort		
Project Nar	<b>ne</b> H-600	Pipeline	Spread I		Al	FE 1	124300	139	Sp	read	H-600 Pip	eline	Spread I
Contract	or Precis	ion							Rep	ort #	19883		
Inspect	or John \	Vhite							Date/	Time	2/10/2021	9:57	' AM
Permit #	TBD			Inspection	Туре	VA S	SWPP		Statio	n Beg	in 15584	+23	
State	VA			Inspection	Area	Full			Stat	ion E	nd 15647	+03	
County	Pittsylvan	а		Gr	ound	Wet				Temp	erature (	°F)	40.00
Municipality	Chatham			We	ather	Clou	ıdy			Rair	Gauge (	in)	0.80
								Rain Ad	cumul	ation	Time (day	ys)	6.00
1. Are the appro	oved (star	nped) E	&S Plan	and PCSM Pl	an pres	sent	on site	e?					Yes
2. Are there act (If yes, notify		-		the limits of demitting Coo						-	)		No
3. Is Constructi followed? (If				e construction ntal Permitting								g	Yes
4. E&S BMPs ( is required.)	(List BMPs	and not	te if insta	lled and main	tained	as p	er the	plan. If o	correctiv	ve acti	on is need	ded,	a picture
E	&S BMPs		C	Compliance Level		Cor	rectiv	e Action			rective Frame	R	Date epaired
Compost Filter So	ock		Aco	ceptable									
Cleanwater Diver	sion Berm		Aco	ceptable									
Equipment Bridge	Э		Acc	ceptable									
Erosion Control E	Blanket		Acc	ceptable									
Housekeeping			Aco	ceptable									
Rock Filter Outlet	t		Acc	ceptable									
Sensitive Resour	ce Buffer		Acc	ceptable									
Sensitive Resour	ce Signage	)	Acc	ceptable									
Silt Fence (Filter	Fabric Fen	ce)	Co	mmunication	Contra	ctor i	s work	ing on repa	airing th				
5. Site Conditi	ons												
Is an unauthoriz beyond defined a photo and imn	limits of d	isturban	ce resulti	ng from earth	disturl	banc	e activ	vity or ine	-				No
Have inactive di	sturbed a	reas (sto	ckpiles, f	final grade) be	een sta	abiliz	ed per	state rec	uireme	nts?			Yes
Are slopes 3:1 a													Yes
Has a new slip/s	slide been	observe	ed? (If ye	es, complete S	Slide R	epor	t Form	1)					No

<b>AFE</b> 124300139	Date/Tir	me 2/10/2021 9:57 AM	Report # 198	183
<b>6. PCSM BMPs</b> (List BMPs and note if picture is required.)	installed and ma	intained as per the plan. If cor	rective action is nee	eded, a
PCSM BMPs	Compliance Level	Corrective Action	Corrective Time Frame	Date Repaired
7. Identify all remedial measures that ha	ave been taken s	since the previous inspection w	as conducted.	
		<u> </u>		
Comments (Reference above questions				
Performed SWPPP Inspection on this sectio working on repairing the identified issue. Other				ictor is
Note: It is a seculities of Notional Dallate	- : Dissbarge Fli	with Sign Countries and Espains	- LOlim- out nome	'Co dhead a
<b>Note:</b> It is a condition of National Polluta maintenance program be conducted to pure weekly basis and after each stormwater	provide for the op	peration and maintenance of all	BMPs to be inspec	cted on a

replacement are needed or have been made for BMPs as a result of the inspection. Failure to conduct the required inspection may result in permit suspension or the imposition of civil penalties. If supplemental monitoring is required

as part of a permit condition this form may be used to meet those monitoring requirements.



<b>AFE</b> 12430013	9	Date/Time	2/10/2021 9:57 AM	М	Report #	
		Pict	ures			
South West Ele  0 50 NE (↑) ● 36*53*39*N, 79*28*4			West Elevatii  ○ 85°E (T) ● 36°52°3°N, 79°25°13°N	V ±14819ft ▲ 810ft	age here	
GPS Location	0		GPS Location	0		
Field Station#			Field Station#			
Pic 7 Desc.	Observing water bar,temporary s and erosion control blanket	stabilization	Pic 8 Desc.	Observing tem bar.	porary stabiliza	ation and water
	Insert image here			Insert im	age here	
GPS Location			GPS Location			
Field Station# Pic 9 Desc.			Pic 10 Desc.			
	Insert image here			Insert im	age here	
<b>GPS Location</b>			<b>GPS Location</b>			
Field Station#			Field Station#			
Pic 11 Desc.			Pic 12 Desc.			

<b>AFE</b> 124300139		Date/Time 2/10/2021 9	9:57 AM	Report #	
		Pictures			
	Insert image here		Insert im	nage here	
GPS Location		GPS Loca	ation		
Field Station#		Field Sta	tion#		
Pic 13 Desc.		Pic 14 Do	esc.		
	Insert image here			nage here	
GPS Location		GPS Loca			
Field Station#		Field Star	tion#		
Pic 15 Desc.		Pic 16 Do	esc.		
	Insert image here		Insert im	nage here	
GPS Location		GPS Loca	ation		
Field Station#		Field Sta	tion#		
Pic 17 Desc.		Pic 18 De	esc.		

Mour Mour	ntai Va	in alley			Visu	ual S	Site	e Ins	spect	ion R	epo	ort		
Project Nar	ne H	-600 Pipe	eline Spread	d I		Al	FE	124300	)139	Sp	read	H-600 Pipe	eline	Spread I
Contract	or P	recision				•	•			Rep	ort #	19888		
Inspect	or Jo	ohn White	)							Date/	Time	2/10/2021	11:0	4 AM
Permit #	TBD			Ir	nspection	Туре	VA S	SWPP		Statio	n Beg	oo+00		
State	VA			li	nspection	Area	Full			Stat	ion E	nd 00+00		
County	Pittsy	/Ivania			Gı	round	Wet				Temp	erature (º	F)	43.00
Municipality	Chath	nam			We	ather	Clou	ıdy			Rair	Gauge (i	n)	0.70
									Rain A	ccumul	ation	Time (day	s)	6.00
1. Are the appro	oved	(stampe	d) E&S Pla	an and	PCSM PI	an pre	sent	on sit	e?					Yes
2. Are there act (If yes, notify			-								-	<b>&gt;</b>		No
3. Is Constructi followed? (If		•							•			7	9	Yes
4. E&S BMPs ( is required.)	(List E	BMPs and	d note if in	stalled	d and mair	ntained	as p	er the	e plan. If	correctiv	/e acti	on is need	ed,	a picture
Εŧ	&S BI	MPs			npliance Level		Coı	rectiv	e Action	1		rective Frame	R	Date epaired
Compost Filter So	ock			Comm	unication									
Housekeeping				Accept	table									
5. Site Conditi	ons													
Is an unauthoriz beyond defined a photo and imn	limits	of distur	bance res	ulting	from earth	n disturl	banc	e acti	vity or ine	-				No
Have inactive di	sturbe	ed areas	(stockpile	s, fina	l grade) b	een sta	abiliz	ed pei	state red	quireme	nts?			Yes
Are slopes 3:1 a	and gr	eater sta	abilized wit	th app	ropriate Bl	MPs as	per	E&S	plans?					Yes
Has a new slip/s	slide b	een obs	erved? (If	f yes, d	complete S	Slide R	epor	t Forn	า)					No

<b>AFE</b> 124300139	С	Date/Ti	me 2/10/2021 11:04 AM	Report # 198	888
<ol><li>PCSM BMPs (List BMPs and note if picture is required.)</li></ol>	installed a	and ma	aintained as per the plan. If corre	ective action is nee	eded, a
PCSM BMPs	Complia Leve		Corrective Action	Corrective Time Frame	Date Repaired
7. Identify all remedial measures that h	ave been	taken	since the previous inspection wa	s conducted.	
Comments (Reference above questions	s as appro	priate.	)		
Performed SWPPP Inspection on the Blairs locations. Other than what was identified an	s yard. The nd added to	CFS ard the pui	ound the perimeter of the yard requinch list there were no issues to repo	res maintenance at rt at the time of Insp	multiple pection.
<b>Note:</b> It is a condition of National Polluta maintenance program be conducted to weekly basis and after each stormwater replacement are needed or have been r	provide fo r event. P	r the o	peration and maintenance of all list in the space provided comme	BMPs to be inspect nts to note if repair	cted on a irs or

inspection may result in permit suspension or the imposition of civil penalties. If supplemental monitoring is required

as part of a permit condition this form may be used to meet those monitoring requirements.



<b>AFE</b> 124300139	9	Date/Time	ne 2/10/2021 11:04 AM Report #						
		Pict	ures						
East Elevation			North West Elevation  o 119°SE (T) ● 36°41'21'N 79°22'7'W ±88ft ▲ 734ft  ert image here						
GPS Location	0		GPS Location	0					
Field Station#			Field Station#						
Pic 7 Desc.	Observing CFS that requires mai	intenance	Pic 8 Desc.	Observing CFS	S that requires	maintenance			
West Elevati  ○ 77°E (T) ○ 36°41′21″N, 79°22′6	Carried Control Labor Michigan Control								
<b>GPS Location</b>	0		GPS Location						
Field Station#	00+00		Field Station#						
Pic 9 Desc.	Observing CFS that requires mai	intenance	Pic 10 Desc.						
	Insert image here			Insert im	age here				
<b>GPS Location</b>			GPS Location						
Field Station#			Field Station#						
Pic 11 Desc.			Pic 12 Desc.						

<b>AFE</b> 124300139		Date/Time	2/10/2021 11:04 A	.M	Report #	
		Pict	ures			
	Insert image here			Insert im	age here	
GPS Location			GPS Location			
Field Station#			Field Station#			
Pic 13 Desc.			Pic 14 Desc.			
	Insert image here			Insert im	age here	
GPS Location			GPS Location			
Field Station#			Field Station#			
Pic 15 Desc.			Pic 16 Desc.			
	Insert image here			Insert im	age here	
GPS Location			GPS Location			
Field Station#			Field Station#			
Pic 17 Desc.			Pic 18 Desc.			

Mour Mour	nta V	ain alley		Visu	ual S	ite In	specti	on F	Repo	ort		
Project Nar	ne	H-600 Pipe	line Spread	I	Al	E 12430	0139	Sp	oread	H-600 Pi	peline	Spread I
Contract	or	Precision			•	•		Rep	ort #	19858		
Inspect	or	Ben Dave	nport					Date/	/Time	2/10/202	1 11:4	47 AM
Permit #	ТВІ	D		Inspection	Туре	VA SWPF	)	Statio	n Beg	<b>in</b> 1385	3+45	
State	VA			Inspection	Area	Partial		Sta	tion Eı	<b>1</b> 395	8+31	
County	Fra	nklin		Gr	ound	Muddy			Temp	erature	(°F)	40.00
Municipality	N/A	١		We	ather	Cloudy			Rain	Gauge	(in)	0.00
							Rain Ac	cumul	ation	Time (da	ays)	0.00
1. Are the appro	ove	d (stampe	d) E&S Pla	n and PCSM PI	an pres	ent on si	te?					Yes
2. Are there act			•						_	)		No
3. Is Constructi				Permitting Coo					•	n cot boi	na	
		•		nental Permittin			•				ng	Yes
4. E&S BMPs ( is required.)	(List	BMPs and	d note if ins	stalled and mair	ntained	as per th	e plan. If c	correcti	ve acti	on is nee	eded,	a picture
E	&S I	BMPs		Compliance Level		Correcti	ve Action			rective Frame	R	Date epaired
Silt Fence (Filter	Fab	ric Fence)	C	Communication	Routine	e maintena	ance. Replac	ce dam	Addres	sed	2/1	0/2021
Equipment Bridge	Э		O	Communication	See co	mments.						
Vegetative Stabili	izati	on (Tempoi	ary)	Acceptable								
5. Site Conditi	ons	3			l							
ls an unauthoriz beyond defined a photo and imn	limi	ts of distur	bance resu	ulting from earth	disturl	ance act	ivity or inef	-				No
Have inactive di	stur	bed areas	(stockpiles	s, final grade) bo	een sta	bilized pe	er state req	uireme	nts?			Yes
Are slopes 3:1 a	and	greater sta	abilized with	n appropriate Bl	MPs as	per E&S	plans?					Yes
Has a new slip/s	slide	been obs	erved? (If	yes, complete S	Slide R	eport For	m)					No

picture is required.)  PCSM BMPs  PCSM BMPs	Compliance Level	ntained as per the plan. If cor  Corrective Action	Corrective Time Frame	Date Repaired
		Corrective Action		
	Level	Odificative Action	Time Frame	Renaired
				rtepanea
<ol> <li>Identify all remedial measures that</li> </ol>	nave been taken si	ince the previous inspection w	as conducted.	
comments (Reference above questio	ns as appropriate.)			
Available for work Received instruction from Lead EI for dai Performed SWPPP inspection on portion Inspection covered area between stations Cloudy with muddy ground conditions ob Observed condition of sections where RC Walked ROW checking on condition of E Made note of condition of erosion/subside Made note of condition of bridge crossing Bridge mats and wattles remain off ROW Perimeter controls and ECD's were inspection observed condition of RCEs, of Observed contractor performing environm Verified completion of punch list items in Continue to monitor ROW for signs of ero Multiple environmental/maintenance issue	of MVP Spread I sec # 13853+45–13958+3 served during inspect DW has been aerially CDs and identifying p ence occurring CIS S- g of S-II2; no change if CIS S-II2 ected; multiple issues culverts, and access remental maintenance section osion	81 (MVP-FR-303.01 to Foggy Ridion seeded and stabilized otential environmental issues -CD6. Condition continues to worn status from previous inspection identified and added to environmoads; no issues identified	sen.	

**Note:** It is a condition of National Pollutant Discharge Elimination System and Erosion and Sediment permits that a maintenance program be conducted to provide for the operation and maintenance of all BMPs to be inspected on a weekly basis and after each stormwater event. Please list in the space provided comments to note if repairs or replacement are needed or have been made for BMPs as a result of the inspection. Failure to conduct the required inspection may result in permit suspension or the imposition of civil penalties. If supplemental monitoring is required as part of a permit condition this form may be used to meet those monitoring requirements.

<b>AFE</b> 12430013	9 Date	e/Time	2/10/2021 11:47 <i>A</i>	AM	Report #	
		Pictu	ıres			
	436" W 23"NE COURSE 207" GPS 02.10.2021 10: cky Mount, VA 24151, United States Accur +/-93.5 Ft ALT			138"W 28"NE COURSE -1 ky Mount, VA 24151, Unite		02.10.2021 10:32:53 r +/-188.4 Ft ALT 1135 Ft
GPS Location	1		GPS Location	2		
Field Station#	13892+00		Field Station#	13889+00		
Pic 1 Desc.	Routine maintenance. Replace damage silt fence along perimeter of ROW.	ed P1	Pic 2 Desc.	Routine mainte fence which ha	enance. Replac as reached effe	e row of P1 silt ctive lifespan.
	37" W 225°SW COURSE 279' GPS  02.10.2021 11: t, VA 24151, United States  Accur +/-134.0 Ft ALT			35 July 200 May 200 Ma	THE COLUMN TO THE	
GPS Location	3		GPS Location	4		
Field Station#			Field Station#	13875+16		
Pic 3 Desc.	View of ROW CIS S-CD6. Bridge mats a wattles remain off ROW	and		Bank CIS S-CI bridge mats	D6 continues to	erode away at
	512" W 272" W COURSE 339 GPS  02.10.2021 10: t, VA 24151, United States  02.07.2021 10: Accur +/-103.7 Ft ALT			1 <mark>1"W 153"SE COURSE 15</mark> cky Mount, VA 24151, Unit		02.10.2021 11:59:44 r+/-162.0 Ft ALT 1118 Ft
GPS Location	5		GPS Location	6		
Field Station#			Field Station#			
Pic 5 Desc.	ROW aerially seeded and stabilized GAMVP-FR-303.01	\S			seeded and stal	oilized CIS

<b>AFE</b> 124300139		Date/Time 2/10/2021 11:	e 2/10/2021 11:47 AM Report #					
		Pictures						
	Insert image here		Insert image here					
GPS Location		GPS Locati	on					
Field Station#		Field Station	n#					
Pic 7 Desc.		Pic 8 Desc	÷.					
	Insert image here			nage here				
GPS Location		GPS Locati	on					
Field Station#		Field Station	n#					
Pic 9 Desc.		Pic 10 Des	с.					
	Insert image here		Insert im	nage here				
GPS Location		GPS Locati	on					
Field Station#		Field Station	n#	_				
Pic 11 Desc.		Pic 12 Des	с.					

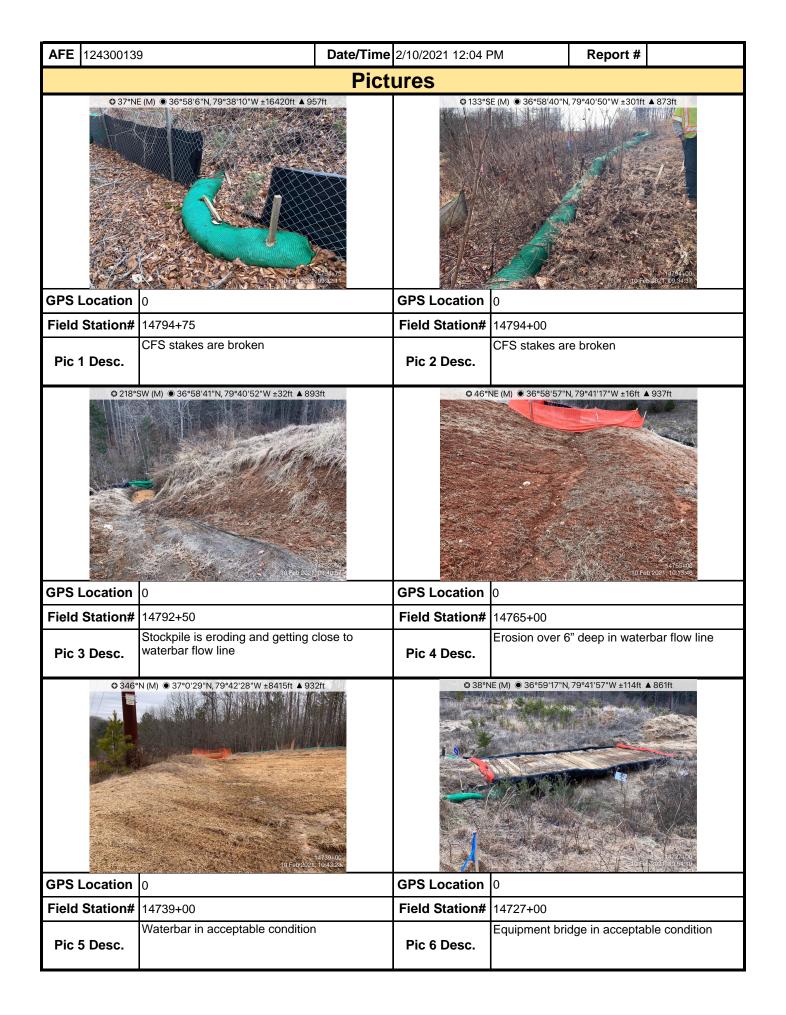
<b>AFE</b> 124300139		Date/Time	2/10/2021 11:47 A	M	Report #	
		Pict	ures			
	Insert image here			Insert im	age here	
GPS Location			GPS Location			
Field Station#			Field Station#			
Pic 13 Desc.			Pic 14 Desc.			
	Insert image here			Insert im	age here	
GPS Location			GPS Location			
Field Station#			Field Station#			
Pic 15 Desc.			Pic 16 Desc.			
	Insert image here			Insert im	age here	
GPS Location			GPS Location			
Field Station#			Field Station#			
Pic 17 Desc.			Pic 18 Desc.			

Mour Mour	nta V	in alley		Visu	ual S	Site	Ins	specti	on Re	epc	ort		
Project Nar	ne l	1-600 Pipe	eline Spread	1	Al	FE 12	4300	139	Spr	ead	H-600 Pipe	eline	Spread I
Contract	or F	Precision			•				Repo	rt #	19890		
Inspect	or	Justin Burd	ch						Date/T	ime	2/10/2021	12:0	04 PM
Permit #	TBD	)		Inspection	Туре	VA SV	VPP		Station	Beg	in 14694-	-77	
State	VA			Inspection	Area	Full			Statio	on Er	nd 14802+	-19	
County	Fran	nklin		Gı	round	Wet			T	Temperature (°F)			43.00
Municipality	N/A			We	ather	Cloud	у			Rain	Gauge (i	n)	0.60
								Rain Ad	n Accumulation Time (days)				6.00
1. Are the appro	oved	l (stampe	d) E&S Pla	n and PCSM Pl	PCSM Plan present on site?							Yes	
2. Are there act (If yes, notify			-	of the limits of o						ings?	•		No
3. Is Construction sequence outlined in the construction notes of the E&S plan set or PCSM plan set being followed? (If No, notify MVP Environmental Permitting Coordinator and explain in comments.)								Yes					
4. E&S BMPs ( is required.)	(List	BMPs and	d note if ins	stalled and mair	ntained	as pe	r the	plan. If o	corrective			ed,	a picture
E	&S B	BMPs		Compliance Level		Corre	ectiv	e Action			rective Frame	R	Date epaired
Compost Filter So	ock		(	Communication									
Vegetative Stabili	izatio	n (Tempoi	rary) (	Communication									
Waterbar			,	Acceptable									
Equipment Bridge	9		,	Acceptable									
5. Site Conditi	ons												
Is an unauthoriz beyond defined a photo and imn	limits	s of distur	bance resi	ulting from earth	n distur	bance	activ	ity or ine	-				No
Have inactive di	sturb	oed areas	(stockpile:	s, final grade) b	een sta	bilized	d per	state req	quirement	ts?			Yes
Are slopes 3:1 a	nd g	reater sta	abilized wit	h appropriate Bl	MPs as	per E	&S p	olans?					Yes
Has a new slip/s	slide	been obs	erved? (If	yes, complete \$	Slide R	eport I	orm	1)					No

AFE	124300139		Date/Ti	me 2/10/2021 12:04 PM	Report # 198	90
	SM BMPs (List BMPs and note if	installed	and ma	aintained as per the plan. If correct	ctive action is nee	eded, a
pic	ture is required.)	•				5.1
	PCSM BMPs	Compl Lev		Corrective Action	Corrective Time Frame	Date Repaired
7. Ide	entify all remedial measures that h	ave beer	n taken :	since the previous inspection was	conducted.	
Comr	nents (Reference above questions	s as appr	opriate.	)		
	e EI performed a SWPPP inspection f ntractor had an environmental crew fo					
inc	luding two location where CFS stakes sion over 6" deep in a waterbar flow	s were bro	oken, one	e location where a stockpile had erod	ed, and one location	
<ul><li>Sin</li></ul>	ce the last SWPPP inspection the ins lian Cave road and 0.60" at Armstron	spection a	rea has r	eceived two precipitation events total		itation at
• The	e ROW ground condition is wet.  pection area has no permanent veget	_		-		
<ul> <li>At t</li> </ul>	he time of inspection temporary vege	tative stal	bilization		d to inhibit erosion	. Two
100	ations with erosion were identified on	i ille pullo	11 1151.			
Note:	It is a condition of National Polluta	ant Disch	arge Fli	imination System and Frosion and	Sediment nerm	its that a
mainte	enance program be conducted to	provide f	or the o	peration and maintenance of all B	MPs to be inspec	cted on a
weekl	y basis and after each stormwater	event. F	Please li	ist in the space provided commen	ts to note if repai	rs or

replacement are needed or have been made for BMPs as a result of the inspection. Failure to conduct the required inspection may result in permit suspension or the imposition of civil penalties. If supplemental monitoring is required

as part of a permit condition this form may be used to meet those monitoring requirements.



<b>AFE</b> 124300139		Date/Time	2/10/2021 12:04 P	М	Report #	
		Pictu	ıres			
	Insert image here			Insert im	age here	
GPS Location		1	GPS Location			
Field Station#			Field Station#			
Pic 7 Desc.			Pic 8 Desc.			
	Insert image here		,	Insert im	age here	
GPS Location			GPS Location			
Field Station#			Field Station#			
Pic 9 Desc.			Pic 10 Desc.			
	Insert image here			Insert im	age here	
GPS Location			GPS Location			
Field Station#			Field Station#			
Pic 11 Desc.			Pic 12 Desc.			


<b>AFE</b> 124300139		Date/Time	2/10/2021 12:04 P	M	Report #			
		Pict	ures					
	Insert image here		Insert image here					
GPS Location			<b>GPS Location</b>					
Field Station#			Field Station#					
Pic 13 Desc.			Pic 14 Desc.					
	Insert image here			Insert im	age here			
GPS Location			GPS Location					
Field Station#			Field Station#					
Pic 15 Desc.			Pic 16 Desc.					
	Insert image here			Insert im	age here			
GPS Location			GPS Location					
Field Station#			Field Station#					
Pic 17 Desc.			Pic 18 Desc.					

Mour Mour	nta V	ain Valley		Visu	ual S	ite In	specti	on F	Repo	ort		
Project Nar	ne	H-600 Pipe	line Spread	I	Al	E 12430	0139	Sp	oread	H-600 Pi	eline	Spread I
Contract	or	Precision			•	<u> </u>		Rep	ort #	19893		
Inspect	or	Ben Farme	r					Date/	/Time	2/10/202	1 1:47	7 PM
Permit #	ТВІ	D		Inspection	Туре	VA SWPF	)	Statio	n Beg	in 15142	2+66	
State	VA			Inspection	Area	Partial		Sta	tion E	nd 15260	)+00	
County	Pitt	sylvania		Gr	Ground Damp				Temperature (°F)			40.00
Municipality	Cha	atham		We	eather Cloudy Rain Gauge (in)					(in)	0.00	
	•			•	Rain Accumulation Time (days)						ys)	0.00
1. Are the appr	ove	d (stampe	d) E&S Pla	n and PCSM Pl	an pres	sent on si	te?					Yes
2. Are there activities occurring outside of the limits of disturbance shown on the plan drawings?								No				
				Permitting Coo					•	+ b -:-		
<b>3.</b> Is Construction sequence outlined in the construction notes of the E&S plan set or PCSM plan set being followed? (If No, notify MVP Environmental Permitting Coordinator and explain in comments.)								Yes				
4. E&S BMPs ( is required.)	(List	: BMPs and	I note if ins	stalled and main	ntained	as per th	e plan. If o	correcti	ve acti	on is nee	ded,	a picture
Εŧ	&S I	BMPs		Compliance Level	Corrective Action Corrective Time Frame				R	Date epaired		
Silt Fence (Filter	Fabı	ric Fence)	(	Communication	P1 is d	egraded a	nd needs to	be rep	Addres	sed	2/1	0/2021
Compost Filter So	ock		,	Acceptable								
Equipment Bridge	Э			Acceptable								
Rock Constructio	n Er	ntrance		Acceptable								
Vegetative Stabil	izatio	on (Tempoi	ary)	Acceptable								
Waterbar			,	Acceptable								
5. Site Conditi	ons	3	•					•			•	
ls an unauthoriz beyond defined a photo and imn	limi	ts of distur	bance resi	ulting from earth	disturl	oance act	tivity or inef	-				No
Have inactive di	stur	bed areas	(stockpile:	s, final grade) be	een sta	bilized pe	er state req	uireme	nts?			Yes
Are slopes 3:1 a						•	•					Yes
Has a new slip/s	slide	been obs	erved? (If	yes, complete S	Slide R	eport For	m)					No

<b>AFE</b> 124300139	Date/Tir	me 2/10/2021 1:47 PM	Report # 198	393						
6. PCSM BMPs (List BMPs and note if	f installed and ma	intained as per the plan. If corr	ective action is nee	eded, a						
picture is required.)  PCSM BMPs	Compliance Level	Corrective Action	Corrective Time Frame	Date Repaired						
	Levei		Time Frame	Kepaneu						
7. Identify all remedial measures that h	have been taken (	since the previous inspection w	ac conducted							
7. Identity an formula medal to me.	lave boon tane	Silice the provided inspection	15 001100000.							
Comments (Reference above question	is as appropriate.)	)								
SWPPP Inspection (Cloudy, 40F) Rain Gauge= 0.0" 15142+66-15260+00										
<ul> <li>-RCE at Rockcreek Road is in good conditi</li> <li>-P1 is degraded and needs to be replaced</li> <li>-CFS is in good condition throughout this sequipment bridge ECDs in place and func</li> </ul>	-EI began inspection at Rockcreek RdEI was accompanied by 2 laborers to address issues as they were discoveredRCE at Rockcreek Road is in good conditionP1 is degraded and needs to be replaced at 15164+00. Environmental crew has corrected this issueCFS is in good condition throughout this sectionEquipment bridge ECDs in place and functioning at all stream/wetland crossingsTemporary/permanent waterbars and end treatments are in good condition and functioning.									
<b>Note:</b> It is a condition of National Pollut	_		•							
maintenance program be conducted to weekly basis and after each stormwate replacement are needed or have been	er event. Please li	ist in the space provided comme	ents to note if repai	irs or						

inspection may result in permit suspension or the imposition of civil penalties. If supplemental monitoring is required

as part of a permit condition this form may be used to meet those monitoring requirements.



<b>AFE</b> 124300139	)	Date/Time	2/10/2021 1:47 PN	Л	Report #		
		Pictu	ures				
NW N 0 1 1 1 1 1 1 1 1 1 1 1 1 1 1 1 1 1 1	937622 LON: -79.551703 ±13ft ▲ 812ft		NE 50 124°SE (T) LAT: 36.937592 LON: -79.551846 ±13ft ▲ 813ft  30 124°SE (T) LAT: 36.937592 LON: -79.551846 ±13ft ▲ 813ft				
GPS Location	See photo		GPS Location	See photo			
Field Station#			Field Station#				
Pic 7 Desc.	Permanent waterbars are in good	d condition.		Perimeter CFS this area.	is in good con	dition throughout	
ODS Laggin	Insert image here		ODG Langting	Insert im	age here		
GPS Location			GPS Location				
Field Station# Pic 9 Desc.			Field Station# Pic 10 Desc.				
	Insert image here			Insert ima	age here		
GPS Location			GPS Location				
Field Station#			Field Station#				
Pic 11 Desc.			Pic 12 Desc.				

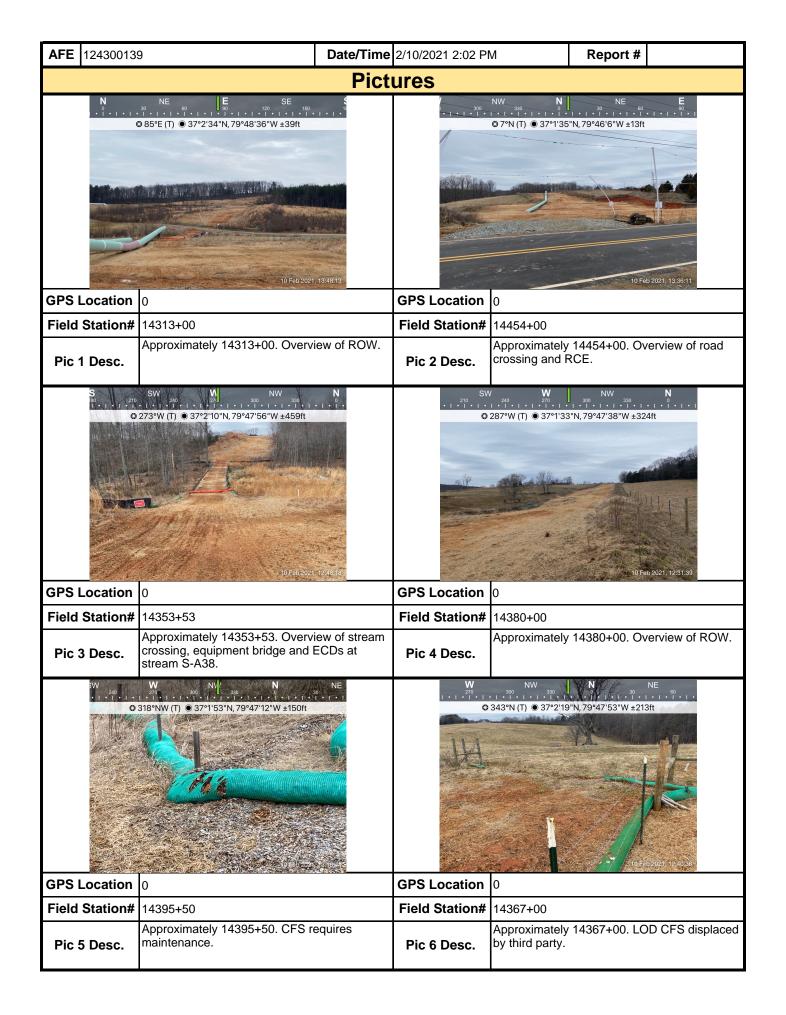
<b>AFE</b> 124300139		Date/Time	2/10/2021 1:47 PM Report #				
		Pict	ures				
	Insert image here			Insert im	age here		
GPS Location			GPS Location				
Field Station#			Field Station#				
Pic 13 Desc.			Pic 14 Desc.				
	Insert image here		,	Insert im	age here		
GPS Location			GPS Location				
Field Station#			Field Station#				
Pic 15 Desc.			Pic 16 Desc.				
	Insert image here			Insert im	age here		
GPS Location			GPS Location				
Field Station#			Field Station#		-	_	
Pic 17 Desc.			Pic 18 Desc.				

Mour Mour	tain Valley	Visu	ual S	Site I	ns	specti	on R	epc	ort				
Project Nar	<b>ne</b> H-600 Pip	eline Spread I		Al	<b>AFE</b> 124300139			Spr	read	H-600 Pipeline Spread			
Contract	or Precision		•					Repo	Report # 19894				
Inspect	or Charles H	lead						Date/T	2 PM				
Permit #	TBD		Inspection	Туре	VA SWI	PP		Station	n Beg	in 14311	+57		
State	VA		Inspection	Area	Full			Stati	on Er	nd 14454	+22		
County	County Franklin			ound	und Muddy			Temperature (°F)				41.00	
Municipality	N/A		We	ather	Cloudy				Rain	Gauge (	in)	0.00	
			•				Rain Ac	cumula	tion	Time (day	/s)	1.00	
1. Are the appro	oved (stamp	ed) E&S Plan	and PCSM PI	an pre	sent on	site	9?					Yes	
2. Are there activities occurring outside of the limits of disturbance shown on the plan drawings?  (If yes, notify the MVP Environmental Permitting Coordinator and explain in comments.)									No				
3. Is Construction sequence outlined in the construction notes of the E&S plan set or PCSM plan set being followed? (If No, notify MVP Environmental Permitting Coordinator and explain in comments.)								g	Yes				
4. E&S BMPs ( is required.)	(List BMPs ar	nd note if insta	alled and main	ntained	as per	the	plan. If o	corrective	e actio	on is need	led,	a picture	
E	&S BMPs	C	Compliance Level	Corrective Action						rective Frame	R	Date epaired	
3rd Party Damag	es	Co	mmunication	Replace CFS with orange CFS				-s					
Compost Filter So	ock	Co	mmunication	Repair damage									
Rock Constructio	n Entrance	Ac	ceptable										
Sensitive Resour	ce Buffer	Ac	ceptable										
Sensitive Resour	ce Signage	Ac	ceptable										
Silt Fence (Filter	Fabric Fence)	Ac	ceptable										
Silt Fence (Reinfo	orce Filter Fen	ce) Ac	ceptable										
Waterbar	aterbar Acceptable												
5. Site Conditions													
Is an unauthorized discharge (such as sediment, gravel, oil, HDD fluid, etc.) occurring to waters, wetlands, or beyond defined limits of disturbance resulting from earth disturbance activity or ineffective BMP? If yes, take a photo and immediately contact MVP Environmental Permitting Coordinator.											No		
Have inactive di	sturbed area	s (stockpiles,	final grade) be	een sta	ıbilized <sub>l</sub>	per	state req	uiremen	ts?			Yes	
Are slopes 3:1 a	and greater s	tabilized with a	appropriate Bl	MPs as	per E&	ιS p	olans?					Yes	
Has a new slip/s	slide been ob	served? (If ye	es, complete S	Slide R	eport Fo	orm	1)					No	

AFE	124300139		Date/Ti	me 2/10/2021 2:02 PM	Report # 19894					
	<b>SM BMPs</b> (List BMPs and note if ture is required.)	installed	and ma	aintained as per the plan. If corre	ctive action is nee	eded, a				
	PCSM BMPs	Comp		Corrective Action	Corrective Time Frame	Date Repaired				
7. Identify all remedial measures that have been taken since the previous inspection was conducted.										
Comn	nents (Reference above questions	s as appr	opriate.	)						
water b Seedin Stream	P inspection of Spread I. Inspection wors, sumps, end treatments, CWDs, g and stabilization practices are programments of sedimer and on daily punch list.	stabilizati gressing. (	on and s Contracto	seeding activities, and general ROW or has addressed and continues to ac	conditions. BMPs li ddress maintenance	sted above. e issues.				
Note:	It is a condition of National Dally to	ont Diach	oorgo El	imination System and Frosion an	d Sodiment nerra	ito the ot o				

replacement are needed or have been made for BMPs as a result of the inspection. Failure to conduct the required inspection may result in permit suspension or the imposition of civil penalties. If supplemental monitoring is required as part of a permit condition this form may be used to meet those monitoring requirements.

maintenance program be conducted to provide for the operation and maintenance of all BMPs to be inspected on a weekly basis and after each stormwater event. Please list in the space provided comments to note if repairs or



<b>AFE</b> 124300139		Date/Time	2/10/2021 2:02 PN	Report #					
		Pict	ures						
	Insert image here		Insert image here						
GPS Location			<b>GPS Location</b>						
Field Station#			Field Station#						
Pic 7 Desc.			Pic 8 Desc.						
	Insert image here			Insert im	age here				
GPS Location			GPS Location						
Field Station#			Field Station#						
Pic 9 Desc.			Pic 10 Desc.						
	Insert image here			Insert im	age here				
GPS Location			<b>GPS Location</b>						
Field Station#			Field Station#						
Pic 11 Desc.			Pic 12 Desc.						

<b>AFE</b> 124300139		Date/Time 2/10	)/2021 2:02 PM	1	Report #					
		Picture	es							
	Insert image here		Insert image here							
GPS Location		GP	S Location							
Field Station#		Fie	ld Station#							
Pic 13 Desc.		Pie	c 14 Desc.							
	Insert image here		,	Insert im	age here					
GPS Location		GP	S Location							
Field Station#		Fie	ld Station#							
Pic 15 Desc.		Pid	c 16 Desc.							
	Insert image here			Insert im	age here					
GPS Location		GP	S Location							
Field Station#		Fie	ld Station#							
Pic 17 Desc.		Pio	c 18 Desc.							

Mountain Valley					Visu	ual S	Site	e In	S	pect	ion l	Rep	ort			
Project Nar	<b>ne</b> H-60	0 Pipe	eline Sprea	ıd I	AFE 124300139						S	pread	H-6	600 Pipeli	ne S	Spread I
Contract	or Preci	sion				•	•				Re	port #	199	901		
Inspect	or Loga	n Box									Date/Time 2/10/2021 4:06					PM
Permit #	TBD				Inspection	Туре	VA	SWPP	)		Stati	Station Begin 13415+51				
State	State VA				Inspection	Area	Par	tial			Sta	ation E	nd	13525+9	9	
County Franklin				Gr	round	Mu	ddy			Temperature (°F)				40	0.00	
Municipality N/A				We	ather	Clo	udy				Rai	n G	auge (in	0.	.00	
,							•			Rain A	ccumu	lation	Tim	ne (days	0.	.00
1. Are the appr	oved (sta	ampe	d) E&S P	lan a	and PCSM PI	an pre	sent	on sit	te	?						Yes
Are there activities occurring outside of the limits of disturbance shown on the plan drawings?  (If yes, notify the MVP Environmental Permitting Coordinator and explain in comments.)										No						
3. Is Constructi followed? (If	No, notif	y MV	P Environ	mer	ntal Permittin	g Coor	dina	itor an	nd	explain	in com	ments	.)			Yes
4. E&S BMPs ( is required.)	LIST BMF	's and	d note if ii	nsta	lled and mair	ntained	as	per th	e	plan. If	correct	ive act	ion	is neede	d, a	picture
	&S BMP	s		С	ompliance Level	Corrective Action							orrective me Frame R		Date Daired	
Compost Filter So	ock			Acc	ceptable											
Silt Fence (Filter	Fabric Fe	nce)		Acc	ceptable											
Waterbar				Acc	ceptable											
Erosion Control E	Blanket			Acc	ceptable											
Vegetative Stabili	ization (Po	ermar	nent)	Acc	ceptable											
5. Site Conditi																
Is an unauthoriz beyond defined a photo and imn	limits of	distu	bance re	sultii	ng from earth	n disturl	ban	ce act	ivi	ity or ine	-					No
Have inactive di	sturbed a	areas	s (stockpile	es, f	inal grade) b	een sta	abiliz	ed pe	er:	state red	quirem	ents?				Yes
Are slopes 3:1 a					• • •				÷							Yes
Has a new slip/slide been observed? (If yes, complete Slide Report Form)											No					

<b>AFE</b> 124300139										
6. <b>PCSM BMPs</b> (List BMPs and note if installed and maintained as per the plan. If corrective action is needed, a picture is required.)										
picture is required.)  PCSM BMPs	Compliance	Corrective Action	Corrective	Date						
. 66 5 6	Level		Time Frame	Repaired						
	+									
7. Identify all remedial measures the	hat have been taken si	nce the previous inspection w	 /as conducted.							
Comments (Reference above ques	stions as appropriate.)									
The EI Traveled and inspected all ECD	Os throughout the row, mo	onitored vegetation growth throu	ghout.							
nspected all stream and wetland cross	sings, checked equipmen	t bridges and protection.								
Monitored RCEs and vegetation stabili	zation on spoil piles .									
Throughout today's inspections there v	were no environmental iss	sues observed at the time of insp	pection.							

**Note:** It is a condition of National Pollutant Discharge Elimination System and Erosion and Sediment permits that a maintenance program be conducted to provide for the operation and maintenance of all BMPs to be inspected on a weekly basis and after each stormwater event. Please list in the space provided comments to note if repairs or replacement are needed or have been made for BMPs as a result of the inspection. Failure to conduct the required inspection may result in permit suspension or the imposition of civil penalties. If supplemental monitoring is required

as part of a permit condition this form may be used to meet those monitoring requirements.

<b>AFE</b> 124300139	9	Date/Time	2/10/2021 4:06 PM	М	Report #	
		Pict	ures			
	North East Elevation  0.214'SW (1) ● 37.089015, 80.005204 ±9 m ▲ 370 m		North Wes  ● 144*SE (T) ● 37.090507,	369		
<b>GPS Location</b>	00000		<b>GPS Location</b>	0000		
Field Station#			Field Station#			
Pic 1 Desc.	Vegetation photo , ECDs in place an functioning at road crossing .	nd	Pic 2 Desc.	inspection toda	en by the EI duay, showing E0 ng . No issues c	CDs and water
	South West Elevation  • 46 NE (T) • 37 089022, 80 005225 ± 6 m ▲ 368 m			North El  o 197'S (T)  o 37.092793,		
<b>GPS Location</b>	0000		<b>GPS Location</b>	00000		
Field Station#	13498+00		Field Station#	13420+00		
Pic 3 Desc.	The EI observed area where stream stabilized with erosion blanket recen moved back onto row to prevent beilight the stream	ntly and P1	Pic 4 Desc.	Work space m inspection.	onitored by the	El during row
	North East Elevation  ○ 218°SW (T) ● 37.09072, -80.020172 ± 5 m ▲ 484 m			East Ele		
GPS Location	0000		<b>GPS Location</b>	0000		
Field Station#			Field Station#	13436+36		
Pic 5 Desc.	Photo showing spoil pile stabilized d El's row inspection today.	luring the	Pic 6 Desc.	Row photo sho stabilized, no i inspection.	owing ECDs in ssues observed	place and row d at time of

<b>AFE</b> 124300139		Date/Time	e 2/10/2021 4:06 PM Report #					
		Pict	ures					
	Insert image here		Insert image here					
GPS Location			GPS Location					
Field Station#			Field Station#					
Pic 7 Desc.			Pic 8 Desc.					
	Insert image here			Insert im	age here			
GPS Location			GPS Location					
Field Station#			Field Station#					
Pic 9 Desc.			Pic 10 Desc.					
	Insert image here			Insert im	age here			
GPS Location			<b>GPS Location</b>					
Field Station#			Field Station#			_		
Pic 11 Desc.			Pic 12 Desc.					

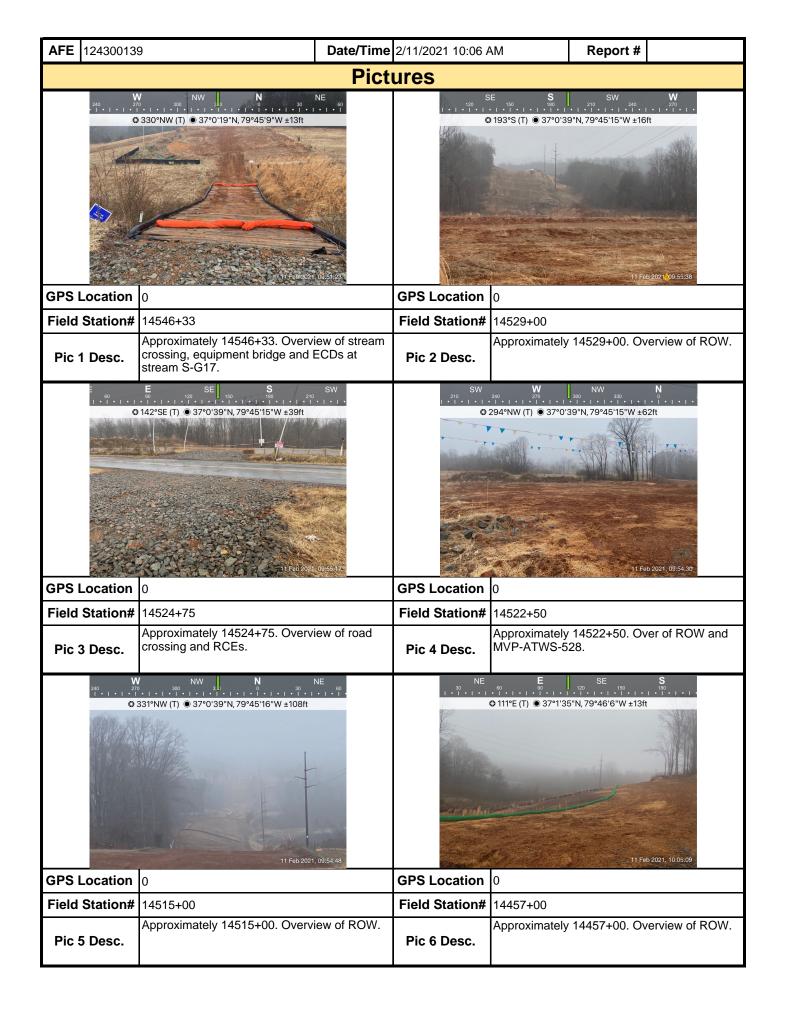
<b>AFE</b> 124300139		<b>Date/Time</b> 2/10/2021 4:06 PI	2/10/2021 4:06 PM Report #					
		<b>Pictures</b>						
	Insert image here		Insert im	age here				
GPS Location		GPS Location						
Field Station#		Field Station#						
Pic 13 Desc.		Pic 14 Desc.						
	Insert image here		Insert im	age here				
GPS Location		GPS Location						
Field Station#		Field Station#						
Pic 15 Desc.		Pic 16 Desc.						
	Insert image here		Insert im	age here				
GPS Location		GPS Location						
Field Station#		Field Station#			_			
Pic 17 Desc.		Pic 18 Desc.						

Mour Mour	tain Valley		Visu	ıal S	Site	Ins	specti	on R	ерс	ort		
Project Nar	<b>ne</b> H-600 Pip	eline Spread I		Al	FE 12	24300	139	Spr	read	H-600 Pipe	eline	Spread I
Contract	or Precision			•				Repo	ort#	19927		
Inspect	or Charles H	ead						Date/T	ime	2/11/2021	10:0	6 AM
Permit #	TBD		Inspection	Туре	VA S	WPP		Station	n Beg	in 14454-	<b>⊦</b> 22	
State	VA		Inspection Area Full Station							nd 14546+	<b>⊦</b> 75	
County	Franklin		Gr	Ground Muddy Temperature (°F)					F)	43.00		
Municipality	N/A		We	ather	Light	Rain			Rain	Gauge (i	n)	0.00
				Rain Accumulation Time (days)					s)	1.00		
1. Are the appro	oved (stampe	ed) E&S Plan	and PCSM Pla	an pres	sent o	n site	∍?					Yes
2. Are there act (If yes, notify			the limits of dermitting Cool							)		No
3. Is Construction sequence outlined in the construction notes of the E&S plan set or PCSM plan set being followed? (If No, notify MVP Environmental Permitting Coordinator and explain in comments.)							Yes					
4. E&S BMPs ( is required.)	(List BMPs an	d note if insta	alled and main	tained	as pe	r the	plan. If o	corrective	e acti	on is need	ed,	a picture
E8	&S BMPs	C	Compliance Level		Corr	ectiv	e Action			rective Frame	R	Date epaired
Cleanwater Diver	sion Pipe	Ac	ceptable									
Compost Filter So	ock	Ac	ceptable									
Equipment Bridge	Э	Ac	ceptable									
Rock Constructio	n Entrance	Ac	ceptable									
Sensitive Resour	ce Buffer	Ac	ceptable									
Sensitive Resource	ce Signage	Ac	ceptable									
Silt Fence (Filter	Fabric Fence)	Ac	ceptable									
Silt Fence (Reinfo	orce Filter Fen	ce) Ac	ceptable									
5. Site Condition	ons											
Is an unauthoriz beyond defined a photo and imn	limits of distu	rbance result	ing from earth	disturl	bance	activ	ity or inet	-				No
Have inactive disturbed areas (stockpiles, final grade) been stabilized per state requirements?										Yes		
Are slopes 3:1 a	and greater st	abilized with a	appropriate BN	/IPs as	per E	&S p	olans?					Yes
Has a new slip/s	slide been ob	served? (If ye	es, complete S	Slide R	eport	Form	1)					No

<b>AFE</b> 124300139	Date/Ti	me 2/11/2021 10:06 AM	Report # 199	27
6. PCSM BMPs (List BMPs and note if i	nstalled and ma	aintained as per the plan. If corre	ctive action is nee	eded, a
picture is required.)	Compliance		Corrective	Doto
PCSM BMPs	Compliance Level	Corrective Action	Corrective Time Frame	Date Repaired
7. Identify all remedial measures that ha	ve been taken	since the previous inspection was	conducted.	
Comments (Reference above questions		•		DOE:
SWPPP inspection of Spread I. Inspection was water bars, sumps, end treatments, CWDs, s	tabilization and s	seeding activities, and general ROW of	conditions. BMPs lis	sted above.
Seeding and stabilization practices are progre Streams running clean and clear of sediment	essing. Contractors at time of inspec	or has addressed and continues to addition. No maintenance issues observe	ldress maintenance ed durina inspection	e issues. n.
<b>3</b>			3 4	
Note: It is a condition of National Pollutar	nt Discharge El	imination System and Erosion and	d Sediment perm	its that a

maintenance program be conducted to provide for the operation and maintenance of all BMPs to be inspected on a weekly basis and after each stormwater event. Please list in the space provided comments to note if repairs or replacement are needed or have been made for BMPs as a result of the inspection. Failure to conduct the required inspection may result in permit suspension or the imposition of civil penalties. If supplemental monitoring is required

as part of a permit condition this form may be used to meet those monitoring requirements.



<b>AFE</b> 124300139		<b>Date/Time</b> 2/11/20	e 2/11/2021 10:06 AM Report #					
		Pictures						
	Insert image here		Insert image here					
GPS Location		GPS I	ocation					
Field Station#		Field	Station#					
Pic 7 Desc.		Pic 8	B Desc.					
	Insert image here			ert image here				
GPS Location			ocation					
Field Station#		Field	Station#					
Pic 9 Desc.		Pic 1	0 Desc.					
	Insert image here		Ins	ert image here				
GPS Location		GPS I	ocation					
Field Station#		Field	Station#					
Pic 11 Desc.		Pic 1	2 Desc.					


<b>AFE</b> 124300139		Date/Time	e 2/11/2021 10:06 AM Report #					
		Pict	ures					
	Insert image here		Insert image here					
GPS Location			<b>GPS Location</b>					
Field Station#			Field Station#					
Pic 13 Desc.			Pic 14 Desc.					
	Insert image here			Insert im	age here			
GPS Location			GPS Location					
Field Station#			Field Station#					
Pic 15 Desc.			Pic 16 Desc.					
	Insert image here			Insert im	age here			
GPS Location			GPS Location					
Field Station#			Field Station#			_		
Pic 17 Desc.			Pic 18 Desc.					

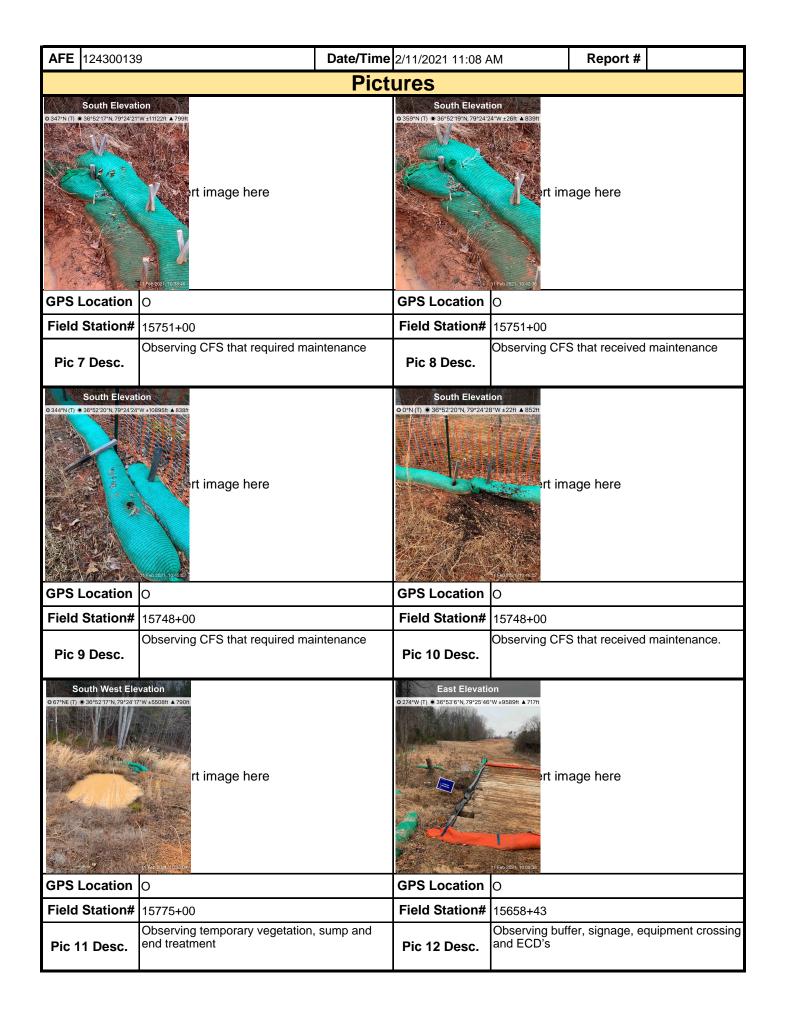
Mour Mour	ita V	ain alley		Visu	ual S	ite Inspe	ecti	on R	Repo	ort		
Project Nar	ne	H-600 Pipe	line Spread	I	Al	E 124300139		Sp	read	H-600 P	ipeline	e Spread I
Contract	or	Precision				<b>.</b>		Rep	ort #	19930		
Inspect	or	John White	)					Date/	Time	2/11/202	21 11:0	D8 AM
Permit #	ТВГ	)		Inspection	Туре	VA SWPP		Statio	n Beg	in 1564	17+03	
State	VA			Inspection Area Full Station End 15772+27								
County	Pitts	sylvania		Gr	ound	Wet			Temp	erature	(°F)	41.00
Municipality	Cha	atham		We	/eatherLight RainRain Gauge (in)						0.70	
					Rain Accumulation Time (days)						6.00	
1. Are the appro	ove	d (stampe	d) E&S Pla	n and PCSM PI	an pres	sent on site?						Yes
2. Are there act			•	of the limits of o					_	)		No
3. Is Constructi	on s	equence	outlined in	the construction	notes	of the E&S pla	an set	or PCS	SM pla		ing	Yes
4. E&S BMPs (is required.)				nental Permittin stalled and mair							eded,	a picture
E	&S E	BMPs		Compliance Level	Corrective Action Corrective Time Frame				Corrective Action		R	Date epaired
Compost Filter So	ock		C	Communication	Contra	ctor repaired up	on disc	covery			2/1	1/2021
Cleanwater Diver	sion	Pipe	,	Acceptable								
Equipment Bridge	Э		ļ	Acceptable								
Erosion Control E	Blank	et	ļ	Acceptable								
Rock Filter Outlet	t		,	Acceptable								
Sediment Filter L	og		,	Acceptable								
Sensitive Resour	ce B	uffer	,	Acceptable								
Sensitive Resour	ce S	ignage	ļ	Acceptable								
Sump Pit			ļ	Acceptable								
5. Site Conditi	ons											
ls an unauthoriz beyond defined a photo and imn	limit	s of distur	bance resu	ulting from earth	disturl	oance activity	or inef	-				No
Have inactive di	stur	bed areas	(stockpiles	s, final grade) be	een sta	bilized per sta	te req	uireme	nts?			Yes
Are slopes 3:1 a						· · · · · ·	s?					Yes
Has a new slip/s	slide	been obs	erved? (If	yes, complete S	Slide R	eport Form)						No

<b>AFE</b> 124300139	Date/Tin	Report # 199	Report # 19930			
<b>6. PCSM BMPs</b> (List BMPs and note if picture is required.)	installed and ma	intained as per the plan. If co	rrective action is nee	eded, a		
PCSM BMPs	Compliance Level	Corrective Action	Corrective Time Frame	Date Repaired		
7. Identify all remedial measures that he	ave been taken s	ince the previous inspection v	vas conducted.			
Comments (Reference above questions	s as annronriate )					
Performed SWPPP Inspection on this section	on. There were issu	es identified and repaired upon o	discovery by the Contr	actor. Other		
than that there were no issues to report at th	ne time of Inspectio	n.				
Note: It is a condition of National Polluta maintenance program be conducted to p						

weekly basis and after each stormwater event. Please list in the space provided comments to note if repairs or replacement are needed or have been made for BMPs as a result of the inspection. Failure to conduct the required inspection may result in permit suspension or the imposition of civil penalties. If supplemental monitoring is required

as part of a permit condition this form may be used to meet those monitoring requirements.





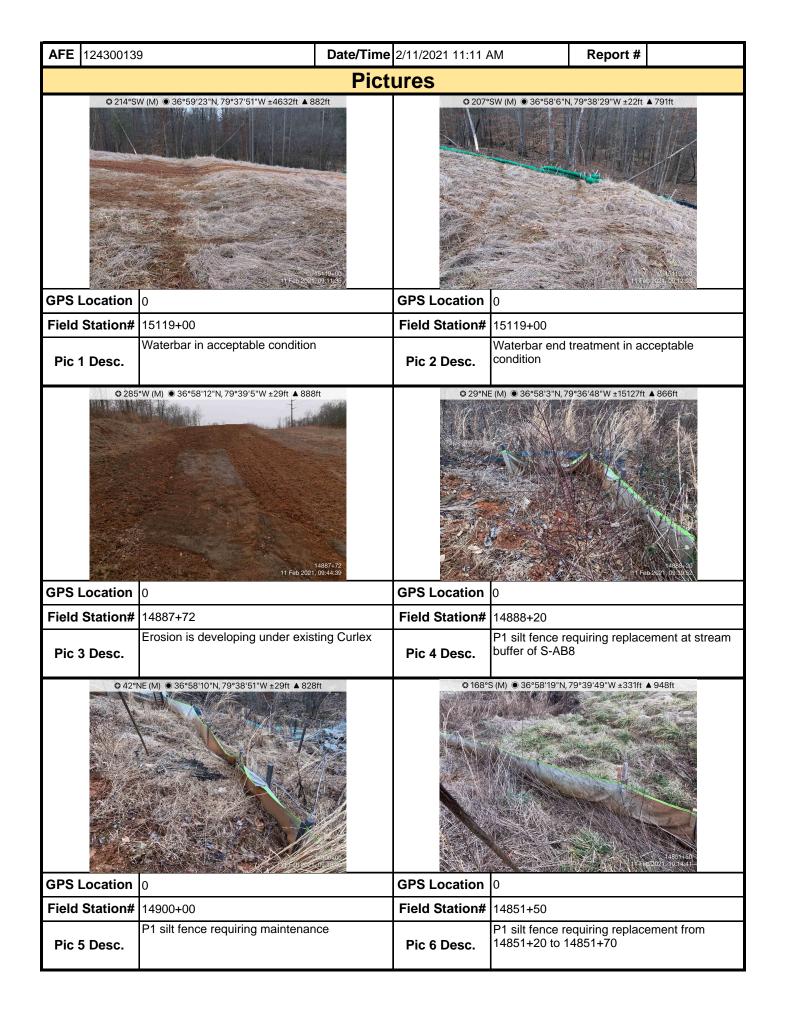
<b>AFE</b> 124300139	9	Date/Time	2/11/2021 11:08 A	ΛM	Report #			
		Pict	ures					
South Elevat 0 360°N (T) © 36°93°32°N, 79°250°	rt image here		East Elevation  © 285°W (T) © 36°53'0"N, 79°25'29"W ±98ft ▲ 739ft					
GPS Location			GPS Location					
Field Station#			Field Station#					
Pic 13 Desc.	Observing water bar, erosion cor sump and end treatment	ntrol blanket,	Pic 14 Desc. Observing temporary vegetation CV and ECD's					
	Insert image here			Insert ima	ge here			
GPS Location			GPS Location					
Field Station#			Field Station#					
Pic 15 Desc.			Pic 16 Desc.					
	Insert image here			Insert ima	ge here			
GPS Location			<b>GPS Location</b>					
Field Station#			Field Station#					
Pic 17 Desc.			Pic 18 Desc.					

Mour Mour	nta V	ain Valley		Visu	ual S	Site In	specti	ion Re	ро	rt		
Project Nar	ne	H-600 Pipe	line Spread	1	Al	<b>E</b> 12430	0139	Sprea	ad H	H-600 Pipe	line	Spread I
Contract	or	Precision				•		Report	# 1	19931		
Inspect	or	Justin Burd	ch c					Date/Tin	ne 2	2/11/2021	11:1	1 AM
Permit #	ТВІ	)		Inspection	Туре	VA SWPF	)	Station E	Begi	<b>n</b> 14802+	19	
State	VA			Inspection	Area	Full		Station	n En	<b>d</b> 14928+	52	
County	Fra	nklin		Gr	ound	Wet		Те	mpe	erature (º	F) 4	11.00
Municipality	N/A	1		We	<b>Yeather</b> Light Rain				ain	Gauge (i	<b>n)</b> (	0.60
				•	Rain Accumulation Time (days)						s) (	6.00
1. Are the appro	ove	d (stampe	d) E&S Pla	n and PCSM Pl	an pres	sent on si	te?					Yes
2. Are there act (If yes, notify			-	of the limits of d Permitting Coo					gs?			No
3. Is Construction sequence outlined in the construction notes of the E&S plan set or PCSM plan set being followed? (If No, notify MVP Environmental Permitting Coordinator and explain in comments.)								Yes				
4. E&S BMPs ( is required.)	(List	: BMPs and	d note if ins	stalled and main	ntained	as per th	e plan. If	corrective a	actio	n is neede	ed, a	a picture
E	&S I	BMPs		Compliance Level		Correcti	ve Action			ective Frame		Date paired
Waterbar			,	Acceptable								
Waterbar End Tre	eatm	ent	,	Acceptable								
Vegetative Stabili	izatio	on (Tempoi	ary) (	Communication								
Silt Fence (Reinfo	orce	Filter Fenc	e) (	Communication								
5. Site Conditi	ons	1	<u> </u>					•		•		
Is an unauthoriz beyond defined a photo and imn	limi	ts of distur	bance resu	ulting from earth	disturl	oance act	tivity or ine	-				No
Have inactive di	stur	bed areas	(stockpile:	s, final grade) be	een sta	bilized pe	er state red	quirements	?			Yes
Are slopes 3:1 a	and	greater sta	abilized witl	h appropriate Bl	MPs as	per E&S	plans?					Yes
Has a new slip/s	slide	been obs	erved? (If	yes, complete S	Slide R	eport For	m)					No

<b>AFE</b> 124300139	24300139								
<ol><li>PCSM BMPs (List BMPs and note if picture is required.)</li></ol>	installe	d and ma	intained as per the plan. If corre	ctive action is nee	eded, a				
PCSM BMPs	_	oliance evel	Corrective Action	Corrective Time Frame	Date Repaired				
7. Identify all remedial measures that h	ave bee	en taken s	since the previous inspection was	conducted.					
Comments (Reference above questions	s as app	ropriate.	)						
The EI performed a SWPPP inspection from 14802+19 to 14928+52 (Access Road MVP-FR-323 to Ramsey Memorial Road). The contractor had an environmental crew foreman walk with the inspector on his inspection. Four issues were submitted for the punch list which included three locations where P1 silt fence requires maintenance/relplacement and one location where erosion was developing under existing Curlex. Other ECDs inspected were in compliance at the time of inspection. Since the last SWPPP inspection only one precipitation event has occurred with 0.60" of precipitation at both Indian Cave Road and Armstrong Road. Light rain began at mid morning.  The ROW ground condition is wet.  At the time of inspection permanent vegetative stabilization was sufficiently established from 14810+00 to 14816+00. From 14920+00 to 14927+00 permanent vegetative stabilization has been established but the area has been grazed heavily by livestock resulting in diminished growth.  At the time of inspection temporary vegetative stabilization was generally adequately established to inhibit erosion. One location with erosion was identified on the punch list.									

weekly basis and after each stormwater event. Please list in the space provided comments to note if repairs or replacement are needed or have been made for BMPs as a result of the inspection. Failure to conduct the required inspection may result in permit suspension or the imposition of civil penalties. If supplemental monitoring is required as part of a permit condition this form may be used to meet those monitoring requirements.

**Note:** It is a condition of National Pollutant Discharge Elimination System and Erosion and Sediment permits that a maintenance program be conducted to provide for the operation and maintenance of all BMPs to be inspected on a



<b>AFE</b> 124300139		Date/Time 2/11/2021 11:11 A	<u> </u>						
		Pictures							
	Insert image here		Insert image here						
GPS Location		GPS Location							
Field Station#		Field Station#							
Pic 7 Desc.		Pic 8 Desc.							
	Insert image here		Insert im	age here					
GPS Location		GPS Location							
Field Station#		Field Station#							
Pic 9 Desc.		Pic 10 Desc.							
	Insert image here		Insert im	age here					
GPS Location		GPS Location							
Field Station#		Field Station#							
Pic 11 Desc.		Pic 12 Desc.							


<b>AFE</b> 124300139		Date/Time	ne 2/11/2021 11:11 AM Report #						
		Pict	ures						
	Insert image here			Insert im	age here				
GPS Location			<b>GPS Location</b>						
Field Station#			Field Station#						
Pic 13 Desc.			Pic 14 Desc.						
	Insert image here			Insert im	age here				
GPS Location			GPS Location						
Field Station#			Field Station#						
Pic 15 Desc.			Pic 16 Desc.						
	Insert image here			Insert im	age here				
GPS Location			GPS Location						
Field Station#			Field Station#			_			
Pic 17 Desc.			Pic 18 Desc.						

Mour Mour	nta V	ain Valley		Visu	ual S	ite Ins	pecti	on F	Repo	ort		
Project Nar	ne	H-600 Pipe	line Spread	I	Al	E 1243001	39	Sp	oread	H-600	Pipeline	e Spread I
Contract	or	Precision				<u> </u>		Rep	ort #	19934		
Inspect	or	Ben Farme	er					Date/	/Time	2/11/2	021 12:	16 PM
Permit #	ТВІ	D		Inspection	Туре	VA SWPP		Statio	n Beg	<b>in</b> 15	260+00	
State	VA			Inspection	Area	Partial		Sta	tion Er	<b>nd</b> 15	370+62	
County	Pitt	sylvania		Gr	ound	Wet			Temp	eratu	re (ºF)	38.00
Municipality	Cha	atham		We	Weather Light Rain Rain Gauge (in)							0.00
	•			•			Rain Ac	cumul	ation	Time (	(days)	0.00
1. Are the appr	ove	d (stampe	d) E&S Pla	n and PCSM Pl	an pres	ent on site	?					Yes
2. Are there act			•						_	)		No
				Permitting Coo					•	1		110
3. Is Constructi followed? (If		•		the construction nental Permittin			•				eing	Yes
4. E&S BMPs ( is required.)											needed,	a picture
Εŧ	F&S BMPs Compliance Corrective Action Corrective							Date epaired				
Silt Fence (Filter	Fab	ric Fence)	C	Communication	P1 is d	amaged and	needs to	be rep	Addres	sed	2/1	1/2021
Cleanwater Diver	sion	Berm	ļ	Acceptable								
Equipment Bridge	Э		ļ	Acceptable								
Rock Constructio	n Er	ntrance	ļ	Acceptable								
Waterbar End Tre	eatm	nent	ļ	Acceptable								
5. Site Conditi	ons	;									ı	
ls an unauthoriz beyond defined a photo and imn	limi	ts of distur	bance resu	ılting from earth	disturl	ance activi	ty or inef	-				No
Have inactive di	stur	bed areas	(stockpiles	s, final grade) be	en sta	bilized per s	tate req	uireme	nts?			Yes
Are slopes 3:1 and greater stabilized with appropriate BMPs as per E&S plans?										Yes		
Has a new slip/s	slide	been obs	erved? (If	yes, complete S	Slide R	eport Form)						No

AFE 124300139								
<b>6. PCSM BMPs</b> (List BMPs and note if picture is required.)	installed and mai	ntained as per the plan. If corr	rective action is ne	eded, a				
PCSM BMPs	Compliance Level	Corrective Action	Corrective Time Frame	Date Repaired				
				-				
7. Identify all remedial measures that ha	ave been taken si	nce the previous inspection wa	as conducted.					
Comments (Reference above questions	as appropriate.)							
SWPPP Inspection (Rain, 38 F) Rain Gauge= 0.0" 15260+00-15370+62								
EI began inspection at Oxford Rd. EI was accompanied by 2 laborers to addre RCEs are in good condition at all road cross P1 is damaged at 15300+00 and needs to b CFS is degraded and needs to be replaced installed P1 to replace CFS due to ROW cor Equipment bridge ECDs in place and function. Temporary waterbars and end treatments a CWDs are in good condition and functioning	sings.  pe replaced. Enviro 15333+18-15342+  nditions.  oning at all stream/  ire in good condition	onmental crew has corrected this in 50. This section has been redlined wetland crossings.  In and functioning.		crew has				

maintenance program be conducted to provide for the operation and maintenance of all BMPs to be inspected on a weekly basis and after each stormwater event. Please list in the space provided comments to note if repairs or replacement are needed or have been made for BMPs as a result of the inspection. Failure to conduct the required inspection may result in permit suspension or the imposition of civil penalties. If supplemental monitoring is required as part of a permit condition this form may be used to meet those monitoring requirements.

Note: It is a condition of National Pollutant Discharge Elimination System and Erosion and Sediment permits that a



<b>AFE</b> 124300139	9	Date/Time	2/11/2021 12:16 F	PM	Report #	
·		Pict	ures			
E SE 120 SE 191 191 191 191 191 191 191 191 191 19	S SW 246 77 246		98°E (T) LAT: 36.9	E   SE   SE   29777 LON: -79,526720	\$ 150 150 ±13ft ▲ 661ft	
GPS Location	See photo		<b>GPS Location</b>	See photo		
Field Station#	15302+00		Field Station#	15313+00		
Pic 7 Desc.	CWDs are functioning as intende	ed.	Pic 8 Desc.	Equipment bridge stream and wetla	e ECDs are ir and crossings	n place at all
	Insert image here			Insert imag	je here	
GPS Location			GPS Location			
Field Station# Pic 9 Desc.			Field Station# Pic 10 Desc.			
	Insert image here			Insert imag	je here	
GPS Location			<b>GPS Location</b>			
Field Station#			Field Station#			
Pic 11 Desc.			Pic 12 Desc.			

<b>AFE</b> 124300139		Date/Time 2/11/2021 12:16 F	ne 2/11/2021 12:16 PM Report #							
		<b>Pictures</b>								
	Insert image here		Insert im	age here						
GPS Location		GPS Location								
Field Station#		Field Station#								
Pic 13 Desc.		Pic 14 Desc.								
	Insert image here		Insert im	age here						
GPS Location		GPS Location								
Field Station#		Field Station#								
Pic 15 Desc.		Pic 16 Desc.								
	Insert image here		Insert im	age here						
GPS Location		GPS Location								
Field Station#		Field Station#		<u> </u>	_					
Pic 17 Desc.		Pic 18 Desc.								

Mour Mour	ita V	ain Valley		Visu	ual S	ite In	specti	on R	ерс	rt		
Project Nar	ne	H-600 Pipe	line Spread	d I	Al	E 12430	0139	Spi	read	H-600 Pip	eline	Spread I
Contract	or	Precision						Repo	ort #	19892		
Inspect	or	Ben Dave	nport					Date/1	Гіте	2/11/2021	1:20	) PM
Permit #	ТВІ	)		Inspection	Туре	VA SWPF	)	Station	n Beg	<b>in</b> 13958	+31	
State	VA			Inspection	Area	Partial		Stati	ion Er	nd 14062	+17	
County	Fra	nklin		Gr	ound	Muddy		-	Temp	erature (	°F)	41.00
Municipality	N/A	1		We	Weather Cloudy Rain Gauge (in)							0.00
				•	Rain Accumulation Time (days)							
1. Are the appro	ove	d (stampe	d) E&S Pla	an and PCSM PI	an pres	sent on si	te?					Yes
			•	of the limits of c					_			No
, , , , , ,				Il Permitting Coo								
		•		the constructior mental Permittin			•				g	Yes
4. E&S BMPs ( is required.)	List	: BMPs and	I note if in	stalled and mair	itained	as per th	e plan. If o	correctiv	e actio	on is need	ded,	a picture
Εŧ	ßS E	BMPs		Compliance Level		Correcti	ve Action			rective Frame	R	Date epaired
Silt Fence (Reinfo	orce	d Filter Fab	ric Fence)	Communication	Routine maintenance.			A	Addressed 2/			1/2021
Silt Fence (Filter	Fabı	ric Fence)		Acceptable								
Vegetative Stabili	zatio	on (Tempoi	ary)	Acceptable								
Rock Constructio	n Er	ntrance		Acceptable								
Compost Filter So	ock			Communication	See co	mments.						
5. Site Conditi	ons							Į.				
beyond defined	limit	ts of distur	bance res	sediment, gravel, sulting from earth Environmental Pe	disturl	oance act	ivity or inef	-				No
Have inactive di	stur	bed areas	(stockpile	es, final grade) be	een sta	bilized pe	er state req	uiremen	nts?			Yes
<u> </u>				th appropriate Bl		•	•					Yes
Has a new slip/s	slide	been obs	erved? (I	f yes, complete S	Slide R	eport For	m)					No

AFE	124300139	Da	te/Tir	me 2/11/2021 1:20 PM	Report # 19	9892			
	SM BMPs (List BMPs and note if				<u> </u>				
pic	ture is required.)					_			
	PCSM BMPs	Compliar Level		<b>Corrective Action</b>	Corrective Time Frame	Date Repaired			
<b>7.</b> Ide	ntify all remedial measures that h	ave been ta	aken s	since the previous inspection was	conducted.				
Comr	nents (Reference above questions	s as approp	riate.)	)					
-Available for work -Received instruction from Lead EI for daily tasks -Light rain with muddy ground conditions during inspection -Performed SWPPP inspection on portion of MVP Spread I section -Covered territory between station# 13958+31-14062+17 (Foggy Ridge Rd to Bonbrook Mill RC2) -Walked ROW making note of condition of ROW and environmental controls -Made note of condition of aerial seeding and stabilizing throughout section -Perimeter controls and ECD's were inspected; 2 issues identified -Inspection observed condition of water bars, sumps, and end treatments along ROW; no issues identified -CFS triple stacks GAS S-KL36 continue to undermine in resource buffer (pictured below) -Continue to monitor ROW for signs of erosion -2 items added to punch list									
mainte weekl	It is a condition of National Polluta enance program be conducted to y basis and after each stormwater ement are needed or have been r	provide for event. Ple	the op ase li	peration and maintenance of all E st in the space provided commer	BMPs to be insponts to note if rep	ected on a airs or			

inspection may result in permit suspension or the imposition of civil penalties. If supplemental monitoring is required

as part of a permit condition this form may be used to meet those monitoring requirements.

<b>AFE</b> 12430013	9 Date/Ti	me 2/11/2021 1:20 P	M	Report #				
	Pi	ctures						
	49" W 116"SE COURSE 217" GPS		148" W 124"SE COURSE 1 acky Mount, VA 24151, Un	100/06/2	02.11.2021 12:13:34 ur +/-53.9 Ft ALT 1077 Ft			
GPS Location	1	GPS Location	2					
Field Station#		Field Station#						
Pic 1 Desc.	Routine maintenance. SSF down along perimeter. Reattach geotech to fencing.	Pic 2 Desc.	Routine mainte perimeter. Rea	enance. SSF do attach geotech t	own along to fencing.			
	8° W 265°W COURSE 342° GPS		24" W 296"NW COURSE 1, VA 24151, United States		02.11.2021 12:57:49 cur +l-87.4 Ft ALT 987 Ft			
GPS Location	3	GPS Location	4					
Field Station#	13988+00	Field Station#	13998+25					
Pic 3 Desc.	View of recently hydroseeded ROW. No iss observed.	Pic 4 Desc.		er GAS S-KL36 ndermine at str				
	256°W 201°S COURSE 255° GPS 02.11.2021 11:59:05 poky Mount, VA 24151, United States Accur +/-22742.8 Ft ALT 109		258" W 241°SW COURSE wy, Rocky Mount, VA 241°S		02-11-2021 12:30:54 our +/-82.4 Ft ALT 1006 Ft			
GPS Location	5	GPS Location	6					
Field Station#	14011+00	Field Station#	13996+96					
Pic 5 Desc.	Contractor replaced P1 silt fence per punch item.	Pic 6 Desc.		paired access ro 02 by adding ro				

<b>AFE</b> 124300139		Date/Time	Time 2/11/2021 1:20 PM Report #						
		Pictu	ures						
	Insert image here			Insert im	age here				
GPS Location			GPS Location						
Field Station#			Field Station#						
Pic 7 Desc.			Pic 8 Desc.						
	Insert image here		,	Insert im	age here				
GPS Location			GPS Location						
Field Station#			Field Station#						
Pic 9 Desc.			Pic 10 Desc.						
	Insert image here			Insert im	age here				
GPS Location			GPS Location						
Field Station#			Field Station#		-	_			
Pic 11 Desc.			Pic 12 Desc.						

<b>AFE</b> 124300139		Date/Time 2	ne 2/11/2021 1:20 PM Report #						
		Pictu	ıres						
	Insert image here			Insert im	age here				
GPS Location		(	GPS Location						
Field Station#			Field Station#						
Pic 13 Desc.			Pic 14 Desc.						
	Insert image here		,	Insert im	age here				
GPS Location			GPS Location						
Field Station#			Field Station#						
Pic 15 Desc.			Pic 16 Desc.						
	Insert image here			Insert im	age here				
GPS Location			GPS Location						
Field Station#			Field Station#						
Pic 17 Desc.			Pic 18 Desc.						

Mour Mour	ntain Valley		Visu	ıal S	Site	e Ins	specti	ion R	ерс	ort		
Project Nar	ne Transco In	terconnect Sta	ation	AF	FE 1	124300	)113	Spi	read	Transco In	terc	onnect Sta
Contract	or Kanahwa			•				Repo	ort#	19849		
Inspect	or John Whit	e						Date/T	Γime	2/9/2021 1	1:28	AM
Permit #	TBD		Inspection	Туре	VA S	SWPP		Station	n Beg	in 00+00		
State	VA		Inspection	Area	Full			Stati	on Eı	nd 00+00		
County	Pittsylvania		Gre	Ground Wet				-	Temp	erature (º	F)	55.00
Municipality	Chatham		Wea	Weather Cloudy					Rain	Gauge (i	n)	0.70
			•	Rain Accumulation Time (days)							s)	6.00
1. Are the appr	oved (stampe	ed) E&S Plan	and PCSM Pla	an pres	sent	on sit	e?					Yes
2. Are there act										,		No
` , , ,			ermitting Coor									
<ol><li>Is Constructi followed? (If</li></ol>	•		e construction ental Permitting				•			,	9	Yes
4. E&S BMPs ( is required.)											ed,	a picture
E	&S BMPs	C	Compliance Level		Cor	rectiv	e Action	ı		rective Frame	R	Date epaired
Compost Filter So	ock	Ac	ceptable									
Housekeeping		Ac	ceptable									
Rock Filter Outlet	t	Ac	ceptable									
Sediment Basin		Ac	ceptable									
Silt Fence (Filter	Fabric Fence)	Ac	ceptable									
Vegetative Stabili	ization (Tempo	rary) Ac	ceptable									
5. Site Conditi	ons											
Is an unauthoriz beyond defined a photo and imn	limits of distu	rbance result	ing from earth	distur	oanc	e acti	vity or ine	-				No
Have inactive di	sturbed areas	s (stockpiles,	final grade) be	en sta	bilize	ed pei	r state red	quiremen	nts?			Yes
Are slopes 3:1 and greater stabilized with appropriate BMPs as per E&S plans?										Yes		
Has a new slip/s	slide been obs	served? (If ye	es, complete S	lide R	epor	t Form	n)					No

<b>AFE</b> 124300113	Date/Tin	ne 2/9/2021 11:28 AM	Report # 19849					
<ol><li>PCSM BMPs (List BMPs and note if i picture is required.)</li></ol>	nstalled and mai	intained as per the plan. If cor	rective action is ne	eded, a				
PCSM BMPs	Compliance Level	Corrective Action	Corrective Time Frame	Date Repaired				
7. Identify all remedial measures that ha	wa baan takan s	ince the provious inspection w	res conducted					
7. Identity all remedial measures that ha		впсе ше ргечоць шэреспол w	as conducted.					
Comments (Reference above questions								
Performed SWPPP Inspection on the Transc	o Facility and Lay	down yard. There were no issues	s to report at the time	of Inspection.				
Note: It is a condition of National Polluta	nt Discharge Elir	mination System and Erosion a	and Sediment perm	its that a				
maintenance program be conducted to p weekly basis and after each stormwater								

replacement are needed or have been made for BMPs as a result of the inspection. Failure to conduct the required inspection may result in permit suspension or the imposition of civil penalties. If supplemental monitoring is required

as part of a permit condition this form may be used to meet those monitoring requirements.

<b>AFE</b> 124300113	3 Date/Ti	<b>me</b> 2/9/2021 11:28 A	M	Report #				
	Pictures							
	South West Elevation  • 24*NE (T)   • 36*49*54*N, 79*20*39*W ±1128π   ▲ 640π			t Elevation N. 79°20°38°W ±42th ▲ 641th				
GPS Location	O	GPS Location	О	A HALL MAN				
Field Station#		Field Station#						
Pic 1 Desc.	Observing temporary vegetation,sediment basin and rock overflow	Pic 2 Desc.	Observing em water pond	ergency overflo	ow at the storm			
	O 351*N (T)    ■ 36*49*52*N, 79*20*38*W ±19ft    ■ 642ft    ■ 642	© 352°	Name of Street, Street	Elevation 79°20'41"W ±656ft	▲ 656ft  b 2021, 10:17:25			
GPS Location	0	GPS Location	0					
Field Station#		Field Station#						
Pic 3 Desc.	Observing emergency overflow at the storm water pond	Pic 4 Desc.	Observing ten pond and ECI	nporary vegetat O's	ion, storm water			
	Insert image here		Insert image here					
GPS Location		GPS Location						
Field Station#		Field Station#						
Pic 5 Desc.		Pic 6 Desc.						

<b>AFE</b> 124300113		Date/Time 2/9/2021 11:28 AM	M	Report #				
	Pictures							
	Insert image here		Insert image here					
GPS Location		GPS Location						
Field Station#		Field Station#						
Pic 7 Desc.		Pic 8 Desc.						
	Insert image here		Insert im	age here				
GPS Location		GPS Location						
Field Station#		Field Station#						
Pic 9 Desc.		Pic 10 Desc.						
	Insert image here		Insert im	age here				
GPS Location		GPS Location						
Field Station#		Field Station#						
Pic 11 Desc.		Pic 12 Desc.						

<b>AFE</b> 124300113		Date/Time 2/9/2021 11:28 Af	М	Report #			
		Pictures					
	Insert image here		Insert image here				
GPS Location		GPS Location					
Field Station#		Field Station#					
Pic 13 Desc.		Pic 14 Desc.					
	Insert image here		Insert im	age here			
GPS Location		GPS Location					
Field Station#		Field Station#					
Pic 15 Desc.		Pic 16 Desc.					
	Insert image here		Insert im	age here			
GPS Location		GPS Location					
Field Station#		Field Station#					
Pic 17 Desc.		Pic 18 Desc.					